MINUTES OF MEETING OF BOARD OF DIRECTORS JULY 16, 2020

THE STATE OF TEXAS
COUNTY OF HARRIS
HARRIS COUNTY MUNICIPAL UTILITY DISTRICT NO. 132

999

The Board of Directors (the "Board") of Harris County Municipal Utility District No. 132 (the "District") convened for its regular session on July 16, 2020 at 3:00 p.m. via videoconference and teleconference in compliance with guidelines promulgated by the Texas Attorney General for use during the COVID-19 statewide disaster in connection with the temporary suspension of certain provisions of the Open Meetings Laws approved by the Office of the Governor of Texas. The President conducted a roll call of the directors named below:

Tim Stine, President
Don House, Vice President
Jerrel Holder, Secretary
Michael Whitaker, Assistant Secretary
Gregg Mielke, Assistant Secretary

All directors were present, except Director Holder, who entered the meeting in progress. The President determined the following additional persons were present: Mr. Nick Bailey of BGE, Inc. ("BGE"), engineers for the District; Ms. Lina Loaiza of Bob Leared Interests, Tax Assessor and Collector for the District; Ms. Karrie Kay of Myrtle Cruz, Inc.("MCI"), bookkeepers for the District; Mr. Allen Jenkins of Inframark ("Inframark"), operator of the District's facilities; Mr. Bob Thomas of ROW Management, LLC; and Ms. Kathleen Ellison, Mr. Seth Isgur and Ms. Jane Maher of Norton Rose Fulbright US LLP ("NRF"), attorneys for the District.

Pursuant to Section 551.054, Texas Gov't Code, as modified by the temporary suspension of certain provisions thereof, notice of the meeting was posted on the District's website within the time limits prescribed by law. A certificate of such posting is attached hereto as *Exhibit A*. The agenda packet was posted on the website as items became available in compliance with the guidelines issued by the Texas Attorney General.

Call to Order. The President called the meeting to order. He noted that the meeting was being held by videoconference and teleconference in accordance with federal, state and county directives to slow the spread of COVID-19 by avoiding meetings that bring people together. He said the notice of the meeting included a toll-free dial-in number for members of the public to call so they can hear the meeting and address the Board. He noted that the meeting was being recorded and a recording would be available upon public request. The President then set out guidelines for the conduct of the meeting. He asked each speaker to identify themselves before speaking. He then proceeded with the meeting business:

- 1. **Public Comments**. There were no public comments.
- 2. **Minutes.** Proposed minutes of the meeting of June 18, 2020 previously distributed to the Board, were presented for approval. Upon motion by Director House, seconded by Director

51158946.3

Mielke, after full discussion and the question being put to the Board, the Board voted unanimously to approve the minutes of the meeting of June 18, 2020, as presented.

3. Review Tax Collector's Report and authorize payment of certain bills. The President recognized Ms. Loaiza, who presented the Tax Assessor and Collector's Report, previously distributed to the Board, a copy of which is attached hereto as *Exhibit B*. She reported that 98.3% of the District's 2019 taxes had been collected to date.

Ms. Loaiza presented to and reviewed with the Board the Delinquent Tax Report, a copy of which is attached hereto as *Exhibit C*.

Upon motion by Director House, seconded by Director Whitaker, after full discussion and the question being put to the Board, the Board voted unanimously to approve the Tax Assessor and Collector's Report, to authorize payment of check numbers 1564 through 1578 from the Tax Account to the persons, in the amounts, and for the purposes stated in the report.

4. Review Bookkeeper's Report, authorize payment of bills and approve Investment Report. The President recognized Ms. Kay, who reviewed the Bookkeeper's Report as of July 16, 2020, the Investment Report, and the Deposit Collateral Report, previously distributed to the Board and attached as *Exhibit D*.

Ms. Kay reported that the Certificate of Deposit ("CD") at Icon Bank matured and that the funds were transferred into LOGIC. She also reported that a CD was opened at Texan Bank and a CD was renewed at Allegiance Bank.

Upon motion by Director House, seconded by Director Mielke, after full discussion and the question being put to the Board, the Board voted unanimously to accept the Bookkeeper's Report and to authorize payment of check numbers 10788 through 10817 from the Operating Account to the persons, in the amounts, and for the purposes stated therein.

- 5. Review Operations Report and authorize District maintenance and termination of delinquent account. The President recognized Mr. Jenkins, who reviewed the Operations Report for June 2020, a copy of which is attached as *Exhibit E*. He reported a 89.6% accountability for the period May 28, 2020 through June 25, 2020.
 - Mr. Jenkins reviewed the Major Maintenance Summary for June 2020.

Mr. Jenkins stated that the District received a shipment of 256 five-eighths inch smart meters on June 18, 2020, and that there are 64 meters left in stock. He also stated that the District received 96 one inch meters that where shipped on June 24, 2020, and that there are 18 meters left in stock. He reported that Inframark has installed 1,160 smart meters as of July 13, 2020.

Director Holder joined at this time.

Mr. Jenkins reviewed the delinquent list. He reported that 116 letters were mailed, 0 delinquent tags were hung, and no accounts were disconnected due to the Board's prior decision to suspend disconnection through August 1, 2020. He discussed with the Board the delinquent process after August 1, 2020. Discussion ensued. Mr. Jenkins stated that Inframark can notify 51158946.3

delinquent accounts that terminations will begin with the next billing cycle, and that customers can contact Inframark if they need to set up a payment plan. Upon motion by Director House, seconded by Director Whitaker, after full discussion and the question being put to the Board, the Board voted unanimously to reinstate the regular delinquent process with the next billing cycle, after sending letters to delinquent accounts notifying them that terminations will begin and that payment plans are available.

Mr. Jenkins requested authorization to turn three accounts over to Collections Unlimited of Texas in the total amount of \$634.26.

Upon motion by Director Whitaker, seconded by Director House, after full discussion and the question being put to the Board, the Board voted unanimously to approve the Operations Report and to turn three accounts over to Collections Unlimited of Texas in the total amount of \$634.26.

- 6. Consider message on water bill re census. The President stated that the Board received a request from Harris County Commissioner Precinct 2 to include a notice about the census on the District's bills. He stated that he spoke with a representative, and requested that the information be revised as the deadline for the census has passed. He noted that the representative would revise the information for the Board's consideration. Upon motion by Director House, seconded by Director Whitaker, after full discussion and the question being put to the Board, the Board voted unanimously to include the census information, once provided, with the District's bills and on the District's website.
- 7. Review Engineer's Report, authorize necessary capital projects and authorize capacity commitments. The President recognized Mr. Bailey, who presented to and reviewed with the Board the Engineer's Report, a copy of which is attached hereto as *Exhibit F*.
- Mr. Bailey presented the draft of the updated Capital Improvements Plan, a copy of which is attached hereto as *Exhibit G*.
- Mr. Bailey stated that the contractor for the Water Plant No. 2 HPT is addressing the final punchlist items, including making repairs to the brick fence.
- Mr. Bailey stated that for the Waterline Replacement, Phase I, the contractor, McKinney Construction, Inc., has switched over the residential service connections to the new water lines, and they are now making repairs to the areas that were disturbed by construction. He presented Pay Estimate No. 5 in the amount of \$70,138.00 to McKinney Construction, Inc.
- Mr. Bailey stated that for the Waterline Replacement, Phase 2, BGE has completed the preliminary design and has submitted the plans for agency review. He requested the Board's authorization to advertise for bids pending the completion of the final design.
- Mr. Bailey stated that BGE is finishing the design work on the Rehabilitation of Lift Station Nos. 2 and 3 and that BGE anticipates advertising for bids next month. He noted that the construction will include a new electrical control panel and wet well equipment at Lift Station No. 3, per Inframark's request.

Mr. Bailey stated that BGE will combine their survey data on the private storm sewer system in front of The Overlook with the information that was provided by Magnaflow. He noted that BGE will prepare an updated overall exhibit on the area when it is complete.

The Board discussed the list of areas for potential drainage improvements. Mr. Bailey stated that BGE received a proposal from Stuckey's in the amount of \$28,961.34 to repair the failed concrete slope paving area at the drainage channel near the wooden bridge. He stated that BGE proposes holding off on the proposal until further information is obtained regarding ownership of the pipelines in the area.

Upon motion by Director Mielke, seconded by Director House, after full discussion and the question being put to the Board, the Board voted unanimously to: (1) approve the Engineer's Report; (2) approve Pay Estimate No. 5 in the amount of \$70,138.00 to McKinney Construction, Inc. for Waterline Replacement, Phase 1; and (3) authorize BGE to advertise for bids for the Waterline Replacement, Phase 2 project pending completion of the final design.

- 8. **Discuss and take action in connection with District communications and website.** The President reported that the website has been updated to include the requirements for Senate Bill 2. He presented draft updates to be posted on the website regarding the new interconnect with Harris County Municipal Utility District No. 151 ("HCMUD No. 151"), and the Waterline Replacement Project, Phase 2, copies of which are attached hereto as *Exhibit H*. It was the consensus of the Board to authorize the posting of the updates to the District's website. The President requested that Inframark provide the HCMUD No. 151 interconnect update to the residents affected by service disruptions.
- 9. Consider FM 1960 Widening issues, including payment for easements and agreements with Texas Department of Transportation. The President recognized Mr. Thomas, who reported that all easements have been received, excluding the three easements from the two property owners who are currently in the condemnation process.
- Mr. Baily stated that there are two additional easements currently with the Harris County Flood Control District ("HCFCD"). He also noted that BGE has not yet received the revised Standard Utility Agreement with the Texas Department of Transportation.
- 10. Executive session pursuant to Section 551.071, Texas Gov't Code, to confer with attorney re matters where the duty of the attorney to the Board requires confidentiality and re potential litigation. Upon motion by Director House, seconded by Director Mielke, after full discussion and the question being put to the Board, the Board voted unanimously to enter into Executive Session at 3:45 p.m. pursuant to Section 551.071 Texas Gov't Code, to confer with their attorney on a matter in which the duty of the attorney to the governmental body under the Rules of Professional Conduct requires confidentiality and regarding potential litigation. At this time all persons left the meeting, except the Board members, Mr. Bailey, Mr. Jenkins, Mr. Thomas, Mr. Isgur, Ms. Ellison and Ms. Maher.
- 11. **Convene in public session.** Upon motion by Director Mielke, seconded by Director House, after full discussion and the question being put to the Board, the Board voted unanimously at 4:31 p.m. to enter into open session. Ms. Ellison checked to see if any public were on the video/teleconference. There were none.

- 12. Any necessary action regarding potential litigation. Upon motion by Director House, seconded by Director Mielke, after full discussion and the question being put to the Board, the Board voted unanimously to authorize Mr. Isgur to proceed with the condemnation of the deed restrictions on the Atascocita 1692 property.
- 13. **AWBD designee for voting.** Ms. Ellison stated that the voting for the board members of the Association of Water Board Directors ("AWBD") will be conducted virtually and that the Board can designate a director to vote on behalf of the Board. Upon motion by Director Holder, seconded by Director Mielke, after full discussion and the question being put to the Board, the Board voted unanimously to appoint the President as the representative and Director Holder as the alternate representative.
- 14. Other director and consultant reports. Ms. Ellison stated that Stages Stores, Inc. went into bankruptcy. She stated that Inframark reviewed the account and that the account has a security deposit of \$78.00 with a current balance of \$54.00. She discussed the procedures for securing a security deposit in a bankruptcy. She asked the Board if it wanted to apply the security deposit to the current balance and to issue a refund for the remaining amount. Upon motion by Director Whitaker, seconded by Director House, after full discussion and the question being put to the Board, the Board voted unanimously to direct Inframark to apply the security deposit to the current balance and to issue a refund for the remaining amount.

The President reported on measures taken to address Mr. Williams' dirty water complaints.

15. Discuss meeting location and take appropriate action, and such other matters as may properly come before it. The Board discussed the next meeting. It was the consensus of the Board to hold the August meeting via videoconference.

THERE BEING NO FURTHER BUSINESS TO COME BEFORE THE BOARD, the meeting was adjourned.

The above and foregoing minutes were passed and approved by the Board of Directors on August 20, 2020.

President, Board of Directors

ATTEST:

Ast Secretary, Board of Directors

(DISTRICT SEAL)



HARRIS COUNTY MUNICIPAL UTILITY DISTRICT NO. 132 NOTICE

In light of the Office of the Governor's statewide disaster declaration related to the spread of the COVID-19 virus, and the temporary suspension by the Texas Attorney General of certain provisions of the Texas Open Meetings Act to allow telephonic or videoconference meetings without requiring a physical meeting location open to the public, take notice that the Board of Directors of Harris County Municipal Utility District No. 132 will meet in regular session, via videoconference at 3:00 p.m. on Thursday, July 16, 2020. Meeting documents can be found at https://www.hcmud132.com/.

VIDEOCONFERENCE MEETING. You can join by computer or any smart device with the Zoom app. Join Zoom Meeting:

https://nortonrosefulbright.zoom.us/j/99269259760?pwd=d3dMeS9YYVIUaUk1N2xzZ0c0TUVVZz09

If you decide not to use the Zoom app you can use the dial-in information below to connect by voice with any phone.

— DIAL IN INSTRUCTIONS: CALL TOLL FREE: 1-346-248-7799 MEETING ID: 992 6925 9760 PASSWORD: 226766

At such meeting, the Board will consider and act on the following matters:

- 1. Receive comments from the public (3 minutes maximum per person);
- 2. Approve minutes of meeting of June 18, 2020;
- 3. Approve Tax Assessor and Collector's Report and authorize payment of bills;
- 4. Approve Bookkeeper's Report, authorize payment of bills, review investment report and any necessary changes;
- 5. Approve Operations Report and authorize District maintenance and termination of delinquent accounts;
- 6. Consider message on water bill re census;
- 7. Approve Engineer's Report, authorize necessary capital projects, and authorize capacity commitments:
- 8. Discuss and take action in connection with District communications and website;
- 9. Consider FM 1960 Widening issues, including acquisition of easements and agreements with Texas Department of Transportation;
- 10. Executive session pursuant to Section 551.071, Texas Gov't Code, to confer with attorney re matters where the duty of the attorney to the Board requires confidentiality and re potential litigation;
- 11. Convene in public session;
- 12. Any necessary action regarding potential litigation;
- 13. AWBD designee for voting;
- 14. Other director and consultant reports;
- 15. Discuss meeting location and time and take appropriate action, and such other matters as may properly come before it.

Maher, Jane

From: Russell Lambert <russ@texasnetwork.com>

Sent: Thursday, July 9, 2020 6:50 PM

To: Maher, Jane

Subject: RE: HCMUD No. 132 July Posting

Follow Up Flag: Follow up Flag Status: Flagged

I have posted the documents.

From: Maher, Jane <jane.maher@nortonrosefulbright.com>

Sent: Thursday, July 9, 2020 5:27 PM

To: Russell Lambert <russ@texasnetwork.com>

Subject: HCMUD No. 132 July Posting

Hi Russ,

Please post the attached documents to the District's website and return the COP to me at your earliest convenience.

Thanks,

Jane Maher | Paralegal Norton Rose Fulbright US LLP 1301 McKinney, Suite 5100, Houston, Texas 77010-3095, United States Tel +1 713 651 5589 | Fax +1 713 651 5246 jane.maher@nortonrosefulbright.com

NORTON ROSE FULBRIGHT

Law around the world nortonrosefulbright.com

CONFIDENTIALITY NOTICE: This email, including any attachments, is confidential and may be privileged. If you are not the intended recipient please notify the sender immediately, and please delete it; you should not copy it or use it for any purpose or disclose its contents to any other person. Norton Rose Fulbright entities reserve the right to monitor all email communications through their networks.

Norton Rose Fulbright Australia, Norton Rose Fulbright LLP, Norton Rose Fulbright Canada LLP, Norton Rose Fulbright South Africa Inc and Norton Rose Fulbright US LLP are separate legal entities and all of them are members of Norton Rose Fulbright Verein, a Swiss verein. Norton Rose Fulbright Verein helps coordinate the activities of the members but does not itself provide legal services to clients. Details of each entity, with certain regulatory information, are available at nortonrosefulbright.com.

HARRIS COUNTY M.U.D. #132 TAX ASSESSOR/COLLECTOR'S REPORT

6/30/2020

Adjustments <u>81,683.88</u> <u>572,473.13</u>

\$

48,810.52

Total Taxes Receivable \$ 590,629.48

Taxes Receivable at: 6/30/2020 \$ 23,638.80

2019 Receivables:

Debt Service

Taxes Receivable: 8/31/2019

Maintenance 9,332.65

bob leared interests

11111 Katy Freeway, Suite 725 Phone: (713) 932-9011 Houston, Texas 77079-2197 Fax: (713) 932-1150

		Month of 6/2020	Fiscal to Date 6/01/2020 - 6/30/2020
Beginning Cash Balance	\$	33,636.22	33,636.22
Receipts:			
Current & Prior Years Taxes Penalty & Interest Additional Collection Penalty Stale Dated Checks Bankruptcy Interest Refund - due to adjustments Rendition Penalty	_	1,034.44 303.15 91.41 157.37 5.81 1,215.46	1,034.44 303.15 91.41 157.37 5.81 1,215.46
TOTAL RECEIPTS	\$	2,807.82	2,807.82
Disbursements:			
CAD Quarterly Assessment Refund - due to adjustments Tax Assessor/Collector Fee Rendition Penalty CAD Portion Postage Tax Certificates Envelopes - May Del Stmts Positive Pay	_	1,078.00 4,162.98 2,234.05 10.05 232.12 30.00 54.30 25.00	1,078.00 4,162.98 2,234.05 10.05 232.12 30.00 54.30 25.00
TOTAL DISBURSEMENTS	(\$	7,826.50)	(7,826.50)
CASH BALANCE AT: 6/30/2020	\$ =	28,617.54	28,617.54

Disbursements for month of July, 2020

Check@	Payee	Description	Amount
1564	Motamedi Properties Texas LP	Refund - due to adjustments	\$ 278.28
1565	Don Griffin Real Estate Inc	Refund - due to adjustments	67.61
1566	DVBHE LLC	Refund - due to adjustments	178.73
1567	Burger King Corp #4777	Refund - due to adjustments	52.44
1568	Ziebarth Randy & Shari	Refund - due to adjustments	86.40
1569	Romero Leonel Albert & Ahidee	Refund - due to adjustments	67.45
1570	Burke Glen W	Refund - due to adjustments	34.31
1571	Hinshaw Brando K	Refund - due to adjustments	61.47
1572	Quitugua Jacob J	Refund - due to adjustments	29.11
1573	Hernandez Gullermo	Refund - due to adjustments	18.00
1574	Buikema Alexis	Refund - due to adjustments	30.55
1575	Robinson Gary H & Phyllis D	Refund - due to adjustments	124.31
1576	Walmart #744	Refund - due to adjustments	183.03
1577	D L Peterson Trust	Refund - due to adjustments	3.77
1578	Bob Leared	Tax Assessor/Collector Fee	 2,563.79
TOTAL DIS	BURSEMENTS		\$ 3,779.25
Remaining	g Cash Balance		\$ 24,838.29

Wells Fargo Bank, N.A.

HISTORICAL COLLECTIONS DATA

Year	Collections Month Of 6/2020	Adjustments To Collections 6/2020	Total Tax Collections at 6/30/2020	Total Taxes Receivable at 6/30/2020	Collection Percentage
2019 2018 2018 2017 2016 2015 2014 2013 2011 2010 2009 2008 2007 2006 2005 2004 2003 2002 2001 2000 1999 1998 1997 1996 1999 1998 1999 1998 1999 1998 1999 1988 1987 1986 1984	1,910.26 162.70 140.74 36.20	1,099.46- 116.00-	563,140.48 531,182.88 566,365.58 567,721.69 577,186.33 596,268.19 592,701.33 698,937.26 987,519.33 1,454,093.59 1,522,906.66 1,474,164.14 1,439,191.03 1,280,418.91 1,774,756.21 2,007,456.15 1,898,821.26 1,765,848.46 1,702,889.94 1,606,559.30 1,508,261.67 1,418,394.68 1,439,047.38 1,404,559.60 1,351,231.35 1,272,691.77 1,190,627.58 1,118,809.31 1,064,724.10 1,010,235.99 1,038,281.57 1,084,280.96 1,084,794.90 1,157,367.54 1,158,289.16 970,629.19	9,332.65 1,717.66 1,130.85 1,086.64 741.21 475.18 416.96 390.36 566.48 862.60 812.42 794.53 619.95 618.59 688.28 164.64 786.24 170.52 176.40 191.10 199.19 202.86 211.83 219.32 223.73 214.91 212.39 211.68 199.63	98.370 99.678 99.801 99.809 99.872 99.920 99.930 99.944 99.947 99.947 99.946 99.957 99.952 99.959 99.959 99.988 99.987 99.988 99.988 99.988 99.983 99.983 99.983 99.983 99.983 99.983 99.983 99.981 100.000 100.000 100.000 100.000 100.000
	(Percentage o	of collections same	period last year	99.017)

HISTORICAL TAX DATA

Year	Taxable Value	SR/CR	Tax Rate	Adjustments	Reserve for Uncollectibles	Adjusted Levy
2019	636,081,390	10 / 10	.090000	81,683.88		572,473.13
2018	592,115,134	21 / 21	.090000	36,530.88	3.24	532,900.54
2017	601,799,049	32 / 32	.094300	21,598.50		567,496.43
2016	591,891,997	40 / 40	.096100	24,007.48		568,808.33
2015	564,467,611	45 / 45	.102400	50,466.59	87.18	577,927.54
2014	523,571,842	51 / 51	.114000	68,403.31	128.55	596,743.37
2013	474,682,503	63 / 63	.125000	44,328.86	236.02	593,118.29
2012	451,286,318	56 / 56	.155000	40,300.52	166.29	699,327.62
2011	449,659,888	78 / 78	.220000	131,465.45	1,166.21	988,085.81
2010	434,510,941	01/56	.335000	114,475.12	655.83	1,454,956.19
2009	454,980,097	01/51	.335000	132,656.05	464.49	1,523,719.08
2008	440,463,925	02/67	.335000	165,583.65	595.67	1,474,958.67
2007	411,626,399	01/10	.350000	137,381.75	882.02	1,439,810.98
2006	366,374,335	01/82	.350000	186,042.05	1,273.32	1,281,037.50
2005	386,345,294	01/73	.460000	149,733.52	1,744.16	1,775,444.49
2004	358,713,310	01/39	.560000	196,911.56	1,173.77	2,007,620.79
2003	339,570,610	04/35	.560000	257,924.17	1,987.94	1,899,607.50
2002	304,739,010	07/35	.580000	238,424.45	1,467.17	1,766,018.98
2001	284,211,440	16/39	.600000	137,823.36	2,202.30	1,703,066.34
2000	247,644,090	15 / 40	.650000	137,047.67	2,936.99	1,606,750.40
1999	223,008,520	11 / 34	.677500	157,458.98	2,457.95	1,508,460.86
1998	206,110,430	32 / 32	.690000	111,247.62	3,564.55	1,418,597.54
1997	199,883,920	00/00	.720520	68,339.32	944.39	1,439,259.21
1996	188,360,160	00/00	.746000	99,171.01	387.62	1,404,778.92
1995	177,642,980	00/00	.761000	66,551.99	408.58	1,351,455.08
1994	174,220,060	00/00	.731000	18,255.63	634.49	1,272,906.68
1993	165,026,400	00/00	.722400	1,074.65	1,261.79	1,190,839.97
1992	155,553,340	00/00	.720000	197.21	962.10	1,119,020.99
1991	157,621,010	00/00	.679000	199.63	1,608.93	1,064,923.73
1990	155,659,125	00/00	.650000		1,547.84	1,010,235.99
1989	159,958,894	16/16	.650000	498.61-	952.63	1,038,281.57
1988	155,029,730	18/18	.700000	620.55-	306.60	1,084,280.96
1987	155,113,920	00/00	.700000	953.33-	49.21	1,084,794.90
1986	165,338,220	00/00	.700000			1,157,367.54
1985	165,469,880	00/00	.700000			1,158,289.16
1984	138,661,313	00/00	.700000			970,629.19

TAX RATE COMPONENTS

Year	Debt Service Rate	Debt Service Levy	Maintenance Rate	Maintenance Levy
2019			.090000	572,473.13
2018			.090000	532,900.54
2017	.009100	54,763.69	.085200	512,732.74
2016	.009600	56,821.62	.086500	511,986.71
2015	.015900	89,736.77	.086500	488,190.77
2014 2013	.027500 .030000	143,951.27 142,348.39	.086500 .095000	452,792.10 450,769.90
2013	.060000	270,707.48	.095000	428,620.14
2012	.125000	561,412.37	.095000	426,673.44
2010	.240000	1,042,356.66	.095000	412,599.53
2010	.240000	1,091,619.62	.095000	432,099.46
2008	.240000	1,056,686.79	.095000	418,271.88
2007	.250000	1,028,436.39	.100000	411,374.59
2006	.250000	915,026.77	.100000	366,010.73
2005	.360000	1,389,478.30	.100000	385,966.19
2004	.40000	1,434,014.82	.160000	573,605.97
2003	.40000	1,356,862.47	.160000	542,745.03
2002	.400000	1,217,944.17	.180000	548,074.81
2001	.510000	1,447,606.39	.090000	255,459.95
2000	.610000	1,507,873.39	.040000	98,877.01
1999	.637500	1,419,400.43	.040000	89,060.43
1998	.650000	1,336,360.02	.040000	82,237.52
1997 1996	.680000 .710000	1,358,319.30 1,336,987.94	.040520 .036000	80,939.91 67,790.98
1995	.727000	1,330,987.94	.034000	60,380.45
1994	.697000	1,213,701.75	.034000	59,204.93
1993	.690000	1,137,430.20	.032400	53,409.77
1992	.690000	1,072,395.08	.030000	46,625.91
1991	.649000	1,017,872.63	.030000	47,051.10
1990	.620000	963,609.76	.030000	46,626.23
1989	.620000	990,360.93	.030000	47,920.64
1988	.670000	1,037,811.82	.030000	46,469.14
1987	.670000	1,038,303.74	.030000	46,491.16
1986	.670000	1,107,766.12	.030000	49,601.42
1985	.670000	1,108,648.25	.030000	49,640.91
1984	.670000	929,030.84	.030000	41,598.35

Notes:

\$1215.46 - REPORTED AS TAXES COLLECTED ON PREVIOUS REPORTS.
TRANSFERRED TO REFUND OF ADJUSTMENTS DUE TO CAD
C/R #21, 10. VARIOUS ACCOUNTS.
2018 116.00
2019 1099.46

\$ 157.37 - STALE DATED CHECK #1471 ISSUED 10/19. 0113-001-0002

Tax Exemptions:	2019	2018	2017
Homestead	.200	.200	.200
Over 65	40,000	40,000	40,000
Disabled	100,000	40,000	40,000

Last Bond Premium Paid:

Payee	Date of Check	Amount
McDonald & Wessendorff	1/14/2020	400.00
1/24/2020 - 1/24/2021		

Adjustment Summary:		2019		
10/2019	/	CORR	002	66,978.34
11/2019	/	CORR	003	11,412.24
12/2019	/	CORR	004	3,113.62
1/2020	/	CORR	005	3,641.92
2/2020	/	CORR	006	2,909.41
3/2020	/	CORR	007	337.29-
4/2020	/	CORR	008	1,449.09-
5/2020	/	CORR	009	3,627.83-
6/2020	/	CORR	010	957.44-
TOTAL				81,683.88

HARRIS COUNTY M.U.D. #132 Homestead Payment Plans

		Tax	Last Payment	Last Payment	Balance
Account	no.	<u>Year</u>	Amount	<u>Date</u>	<u>Due</u>
*Total	Count 0				
(I) - BLI	Contract	(A) -	- Delinguent	Attorney	Contract

Standard Payment Plans

		Last	Last	
	Tax	Payment	Payment	Balance
Account no.	<u>Year</u>	<u>Amount</u>	<u>Date</u>	<u>Due</u>

PERDUE, BRANDON, FIELDER, COLLINS & MOTT, L.L.P. HARRIS COUNTY M.U.D. # 132 DELINQUENT TAX REPORT

July16, 2020

Delinquent 2019 accounts have been turned over to us for collection. We are reviewing accounts in preparation to send initial demand letters and we are beginning phone calls. This report covers delinquencies prior to 2019.

I. Lawsuits have been filed on the following accounts; where appropriate, delinquent 2019 taxes are included in the suits.

1. 2208744	Troy D. Hitt/Crossfit Haste — personal property at 8090 FM 1960 E Suit filed. Judgment was signed on 6/5/2020 and the	2015-2018	353.46
	independ in final An abstract of independent back and filed		
	judgment is final. An abstract of judgment has been filed.		
	A judgment letter was sent to the owner advising that the		
	account needs to be paid but the letter was recently		
	retuned by the post office.		
2. 2130307	Buckles N Bling — personal property at 7924 FM 1960 E	2012-2014	283.92
	Suit filed; judgment was signed on 1/15/15. The judgment		
	is final; an abstract of judgment has been filed. The		
	business appears to be closed. The account has been		
	deleted for tax years 2015 and 2016.		
3. 2288230	Royal Pawn 2 LLC — personal property at 8502 FM 1960 Rd E	2016-2018	140.49
	Suit filed. The account has been paid in full ; the 2019		
	taxes were also paid.		
4. 2208721	Lauren D. Hobbs/La Dolce Vita Boutique — personal	2015-2016	135.11
	property at 7924 FM 1960 E		
	Suit filed. Judgment was signed on 1/8/18; the judgment is		
	final. We have filed an abstract of judgment. The account		
	is not on the tax roll after 2016.		
5. 2129324	Dragonfly Boutique LLC — personal property at 19250 W	2014-2015	120.15
	Lake Houston Pkwy		
	Suit filed. Judgment was signed on 11/6/15; the judgment		
	is final. An abstract of judgment has been filed and a writ		
	of execution was sent to the constable for collection.		
	Melody responded and committed to pay in installments		
	but they failed to pay the 2014 and 2015 taxes so another		
	writ of execution was sent to the constable for collection.		
	The constable says that the business is vacant, so we have		
	closed our suit.		
6. 2219313	Touchstone Wireless Inc. — 6440 FM 1960	2015	76.13
	Suit filed; a new judgment will be submitted on 7/10/20.		
	They also owe another client we represent.		
7. 2208959	Atascocita Family Dentistry — personal property at 7058 FM 1960 E	2018	28.05
	Suit filed; a hearing date will be set when the defendant		
	has been served. They also owe another client we		
	represent.		

II. The following property owners have an over-65 or disability deferral.

Account #		Name	Year	Base Tax
1.	106-550-000-0006	Patricia K. Spadachene — 7727 Hurst Forest Dr.	2005-2018	2,918.76
2.	106-552-000-0005	Nancy L. Rutherford — 19619 Sweetgum Forest Dr.	2003 &	2,116.54
			2006-2011	
			&	
			2013-2014	
			&	
			2016	
3.	114-375-009-0027	Richard Ambrose — 8302 Bunker Bend Dr.	2008-2018	1,594.53
4.	114-377-004-0042	John D. & Zane E. Holloway — 8503 Pines Place Dr.	2015-2018	316.28

III. The following owners have filed for bankruptcy protection; claims have been filed on behalf of the District.

ini incidiowing own	ers have med for build apter protection, claims have been med	a on benun or	the District.
Account #	Name	Year	Base Tax
1. 2195740	Styles for Less — personal property at 6625 FM 1960 E	2017	128.31
2. 2047089	Texas Portraits LP — personal property at 6625 FM 1960	2013-2015	13.16
	E		
	Paid in full.		
3. 2118000	Jack's Carpet Inc. — personal property at 6625 FM 1960	2012-2013	6.29
	E		
	Paid in full.		

IV. Other accounts with base tax greater than \$400.

Account #	Name	Year	Base Tax
1. 114-302-003-0014	Golf Villas Association-Common Area Golf Villas of	1991-2018	3,691.91
	Atascocita on Deaton Dr.		
	We are reviewing title work in preparation for suit.		
	Delinquent 2019 taxes will be included in the suit.		
2. 2203946	Houston Cutlery LLC — personal property at 8023 FM	2015-2017	412.38
	1960 E		
	The company has forfeited. Their sales tax permit expired		
	in 2015.		

This report covers accounts with base tax greater than \$400 and all accounts in suit, bankruptcy or deferral.

Report frequency: Quarterly Date of last report: April 16, 2020

Summary for Cash Report of July 16, 2020

	Debt Service Fund	Capital Projects Fund	General Operating Fund
PREVIOUS CASH BALANCE		0.00	108,380.88
CASH RECEIPTS			630,167.78
INTEREST		0.00	83.07
TRANSFERS		0.00	0.00
DISBURSEMENTS	0.00	0.00	(588,582.12)
ENDING CASH BALANCE	0.00	0.00	150,049.61
PREVIOUS INVESTMENTS	0.00	0.00	9,098,666.32
DEPOSITS	0.00	0.00	0.00
INTEREST	0.00	0.00	15,904.33
TRANSFERS	0.00	0.00	(265,036.00)
ENDING INVESTMENTS	0.00	0.00	8,849,534.65
CURRENT BALANCE	0.00	0.00	8,999,584.26
	Customer Deposits		190,083.38
	Operating Reserve		2,000,000.00
	Capital Projects Reserve		6,000,000.00
	Debt Service Reserve		0.00
	Net Funds Available		809,500.88



Myrtle Cruz, Inc.

 $1621\ Milam,\ 3rd\ Floor\ .\ Houston,\ Tx\ 77002-8017\ .\ (713)759-1368\ .\ fax\ 759-1264\ .\ email\ first_last@mcruz.com$

HARRIS CO. MUD # 132

Cash Report for Meeting of July 16th, 2020

GENERAL OPERATING FUND (1620P)	:	BBVA	BANK	XXX3314	(:
--------------------------------	---	-------------	------	---------	----

SENERAL OF EIGHT ING (1020F) . BBVA BANK XXX3314 (:	
Previous cash balance, June 18th, 2020	108,380.88
plus: 1150: water & sewer revenue. plus: 2161: customer meter deposits. plus: 4202: inspection fees. plus: 4300: reg wtr auth revenue. plus: 4330: penalties & interest-svc accts. plus: 06/01 interest. plus: AWBD 2 conf/golf refund ck 905134. plus: 06/18 VOID CK 10751 Domain List are included in our current plus: 07/01 Hc153 Ls exp ck 8705. plus: 07/10 City of Houston SPA Mar 2020. plus: 07/16 trf frm Logic.	1,871.00 2,262.74 87,420.43 98.54 83.07 145.00
Total Deposits :	630,250.85
less: 06/15 service charge. less: 06/16 dep ret. less: 06/16 dep ret. less: 06/26 dep ret.	18.00 416.50 102.10 152.40
less checks completed at or after last meeting: 10753 VOID CK 10753 not used	0.00 97,952.00 148.81
10790 Hudson Energy; 5 acts 5/21-6/22	9,225.91
Beginning cash balance, July 16th, 2020	630,616.01
less checks to be presented at this meeting: 10791 Tim Stine; 06/18,6/16,7/7,website director fees/expenses 6310 regular meeting 150.00 6310 AJOB mtg 06/16 150.00 6514 payroll taxes 45.90- 6514 withholding 28.00- 6310 7/7 Eng mtg 150.00 6310 website work 150.00 10792 Don House; 06/18 director fees/expenses	526.10
10792 Don House; 06/18 director fees/expenses	138.52
10793 Jerrel Holder; 06/18 director fees/expenses	138.52
10794 Michael Whitaker; 06/18,7/7 director fees/expenses	277.05
10795 Gregg Mielke; 06/18 director fees/expenses	138.52



HARRIS CO. MUD # 132

Cash Report for Meeting of July 16th, 2020 Page: 2 6514 payroll taxes 10796 Norton Rose Fulbright US LLP; 9495209040/1001099855 thru 6/3 22,002.64 6320 legal fees 3,863.11 6320 FM1960 condemnation 18,139.53 2.339.12 10798 Inframark LLC; 52976 Oper. Jun 2020.
6332 residen eq 2880 7,200.00
6332 commerl eq 675 1,687.50
6340 office expenses 3,605.00
6332 WT plants 1,500.00
6332 Lift stations 750.00 14,742.50 10799 Inframark LLC; 1130160/1130163 billing operations/Meters.... LLC; 1130160/1130163 billing operations/
6235 r&m-lift station1 31,306.70
6235 r&m-lift stations 3,291.28
6235 r&m - sewer 4,388.96
6135 r&m - water 33,650.06
6135 r&m - water plant 5,963.48
6275 inspections 1,771.96
6324 laboratory fees 441.10
6332 administrative 521.85
6325 AMR Meter replcmn 23,409.00 104,744.39 10800 Atascocita Joint Operations Board; Jul Sch B & C..... 36,459,20 6201 schedule B cost 19,692.04 6201 schedule C cost 16,767.16 78,862.34 10802 Accurate Utility Supply Inc; inv 160091/160203 r&m mtrs.... 111,520.00 6335 256 meters 75,520.00 36,000.00 9.00 75.00 19.80 9.00 10809 Justin Carson; dep ref.

2161 customer meter depos
1150 less final bill
10809 Justin Carson; dep ref.
2161 customer meter depos
2161 customer meter depos
1150 less final bill
10810 Lakeisha Brown; dep ref. 7.00 10810 Lakeisha Brown; dep ref..... 15.80 6.20 78.00 78.00 10813 Patty/Jon Burmeister; dep ref..... 5.80

HARRIS CO. MUD # 132

Cash Report for Meeting of July 16th, 2020 Page: 3	
2161 customer meter depos 65.00 1150 less final bill 59.20- 10814 West Harris County Regional Water Authority; billing 10815 CenterPoint Energy; act @ 5 locations	70,138.80
nravious cash halanco	}
06/01-06/30) >
TIME DEPOSIT INVESTMENTS:	
Texas Exchange Bank; 8/26/19 due 2/24/20 @2.26%	246,072.27
Central Bank; 09/04/19 due 09/04/20 @2.10%	240,000.00 240,000.00
Allegiance Bank; 7/10/20 due 1/08/21 @.50%	245,454.41
previous balance 240,000.00 interest earned 5,454.41 Spirit of Texas; 2/20/20 due 2/20/2021 @1.80. Veritex Bank; 2/20/2020 due 2/20/2021 @1.80%. Wallis State Bank; 3/8/20 due 3/8/21 @1.1%.	240,000.00
Wallis State Bank; 3/8/20 due 3/8/21 @1.1%	240,000.00 246,824.57 240,000.00
purchase CD 240,000.00	240,000.00
DEMAND DEPOSIT INVESTMENTS: BBVA Bank; MMS xxxxx0486	187,527.66
BBVA Bank; MMS xxxxx0486 180,906.15 05/01 interest 18.92 05/15 service cha 18.00- 06/01 interest 20.51 06/15 service cha 18.00- closed bancorpico 246,618.08 purch Texan CD 240,000.00- Logic (Texstar); xxxxxx2001 previous balance 6.984.863.33	
purch Texan CD 240,000.00- Logic (Texstar); xxxxxx2001	6,723,655.74
previous investments 9,098,666.32	
interest 15,904.33 transfers 265,000.00) —
withdrawals < 36.00 ending investments	8,849,534.65
GENERAL OPERATING FUNDS AVAILABLE July 16th, 2020	\$8,999,584.26
=	

Operating Budget for Fiscal Year Ending 5/31/2021 Comparison as of 7/16/2020 Recap of Revenues and Expenditures

June 2020

July 16, 2020 report

						1 months	
	Cu	rrent Period		Annual	Fiscal	Year-to-Date	
REVENUES	Actual	Budget	Variance	Budget	Actual	Budget	Variance
Operating Revenue	360,464.84	333,000	27,465	4,320,000	360,464.84	333,000	27,465
Water Revenue	58,182.99	60,000	(1,817)	700,000	58,182.99	60,000	(1,817)
Sewer Revenue	53,003.79	55,000	(1,996)	650,000	53,003.79	55,000	(1,996)
Surface Water Conversion	87,420.43	88,000	(580)	990,000	87,420.43	88,000	(580)
Shared LS(#1)	14,067.98	6,500	7,568	78,000	14,067.98	6,500	7,568
Penalty & Interest	98.54	0	99	40,000	98.54	0	99
Maintenance Taxes	0.00	0	0	545,000	0.00	0	0
Strategic Partnership Rev	147,691.11	123,500	24,191	1,317,000	147,691.11	123,500	24,191
Miscellaneous	0.00	0	0	0	0.00	0	0
Non-Operating Revenue	18,250.14	9,500	8,750	111,000	18,250.14	9,500	8,750
Taps & Inspections	2,262.74	2,500	(237)	30,000	2,262.74	2,500	(237)
Interest Income	15,987.40	7,000	8,987	81,000	15,987.40	7,000	8,987
Miscellaneous	0.00	0	0	0	0.00	0	0
TOTAL REVENUES	378,714.98	342,500	26.215	4,431,000	378,714.98	242 500	
TOTAL REVENUES	370,714.90	342,300	36,215	4,431,000	370,714.90	342,500	36,215
	0	mant Dariad		A	F'1	V 1 D 1	
EXPENDITURES		rrent Period		Annual		Year-to-Date	- 1
EXPENDITURES	Actual	Budget	Variance	Budget	Actual	Budget	Variance
Operating	267,992.14	696,159	120 177	3,302,949	267 002 44	606 1E0	15.245
District Management	1,073.71	1,580	428,167 506	62,551	267,992.14 1,073.71	696,159 1,580	17,267 506
District Management District Consultants	28,554.81	27,505	(1,050)	347,560	28,554.81	27,505	(1,050)
District Operations	238,363.62	256,174	17,810	2,892,838	238,363.62	256,174	17,810
Non-Operating	319,418.78	410,900	91,481	3,245,814	319,418.78	410,900	91,481
TOTAL EXPENDITURES	587,410.92	696,159	108,748	6,548,763	587,410.92	696,159	108,748
SURPLUS OR (DEFICIT)	(208,695.94)	(353,659)	144,963	(2,117,763)	(208,695.94)	(353,659)	144,963
Net Operating Income	92,472.70	(363,159)	455,632	1,017,051	92,472.70	(363,159)	44,732
Net Non-Operating Income	(301,168.64)	(401,400)		(3,134,814)	(301,168.64)	(401,400)	100,231
		0	indicates an unfa	vorable variance			
Beginning Balance	9,207,047.20				9,207,047.20		
Net Surplus or (Deficit)	(208,695.94)				(208,695.94)		
Deposits Received	1,871.00				1,871.00		
Deposits Refunded	(638.00)				(638.00)		
Annual Escheat Funds	0.00				0.00		
Correct fees/exp to 2020	0.00				0.00		
Ending Balance	8,999,584.26			-	8,999,584.26		
	-,,				-,,		
Cash Report Balance	8,999,584.26						
Customer Deposits	190,083.38				0.00		
Operating Reserve	2,000,000.00						
Capital Projects Reserve	6,000,000.00						
Debt Service Reserve	0.00						
Net Funds Available	809,500.88						
	,						

Operating Budget for Fiscal Year Ending 5/31/2021 Comparison as of 7/16/2020 Breakout of Expenditures

						1 months	
	С	urrent Period		Annual			Year-to-Date
EVENDENDE	Actual	Budget	Variance	Budget	Actual	Budget	Variance
EXPENDITURES DISTRICT MANAGEMENT							
DISTRICT MANAGEMENT Director Fees	1,073.71	1,580.00	506	62,551	1,073.71	1,580	506
Payroll Tax	1,350.00 -131.29	1,800.00 -220.00	450	17,250	1,350.00	1,800	450
Election Expense	0.00	0.00	(89) 0	1,621 0	-131.29	(220)	(89)
Travel Expenses/Registration	-145.00	0.00	145	8,000	0.00 -145.00	0	0
Membership Dues	0.00	0.00	0	680	0.00	0	145 0
Insurance & Bonds	0.00	0.00	0	35,000	0.00	0	0
DISTRICT CONSULTANTS	28,554.81	27,505.00	(1,050)	347,560	28,554.81	27,505	(1,050)
Legal Fees	3,863.11	7,070.00	3,207	84,840	3,863.11	7,070	3,207
Auditing Fees	0.00	0.00	0	17,500	0.00	0	0
Engineering - General	11,097.35	7,000.00	(4,097)	84,000	11,097.35	7,000	(4,097)
Financial Advisor Fees Accounting Fees	0.00	0.00	0	0	0.00	0	0
Operator	1,935.00 11,659.35	1,935.00	0	23,220	1,935.00	1,935	0
Operator Fees - General	11,659.35	11,500.00 11,500.00	(159)	138,000 138,000	11,659.35	11,500.00	(159)
Operator Fees - Special	0.00	0.00	(159) 0	138,000	11,659.35 0.00	11,500 0	(159)
DISTRICT OPERATIONS	238,363.62	256,174.00	17.010	2 002 020	220 202 00	050 474	
Repairs and Maintenance	78,600.48	80,000.00	17,810	2,892,838 960,000	238,363.62 78,600.48	256,174 80,000	17,810
R&M - Water Plant	5,963.48	15,000.00	9,037	180,000	5,963.48	15,000	9,037
R&M - Water Distribution	33,650.06	25,000.00	(8,650)	300,000	33,650.06	25,000	(8,650)
R&M - Sanitary Wastewater Collection	38,986.94	30,000.00	(8,987)	360,000	38,986.94	30,000	(8,987)
R&M - Storm Water Collection General	0.00	10,000.00	10,000	120,000	0.00	10,000	10,000
R&M - General	0.00	0.00	0	0	0.00	0	0
Atascocita Central Plant Purchased Sewer Service "B"	36,459.20	37,324.00	865	462,888	36,459.20	37,324	865
Purchased Sewer Service "C"	19,692.04 16,767.16	19,679.00 17,645.00	(13)	236,148	19,692.04	19,679	(13)
Major Repairs / Adjustments	0.00	0.00	878 0	211,740 15,000	16,767.16 0.00	17,645 0	878
Shared Lift Stations LS 3,4	0.00	1,500.00	1,500	18,000	0.00	1,500	0 1,500
Bulk Water Purchased (HC153)	0.00	0.00	0	0	0.00	0	0
Laboratory Fees	441.10	400.00	(41)	4,800	441.10	400	(41)
Chemicals	0.00	3,000.00	3,000	36,000	0.00	3,000	3,000
Permits & Assessments	0.00	0.00	0	13,400	0.00	0	0
WHCRWA	97,952.00	112,000.00	14,048	1,163,000	97,952.00	112,000	14,048
Utilities Office Expense, Postage	9,374.72	10,700.00	1,325	101,000	9,374.72	10,700	1,325
District Communications	4,063.12 -228.00	4,500.00 250.00	437 478	54,000 1,750	4,063.12 -228.00	4,500	437
Drainage Channel Maintenenace(Stuckey)	11,701.00	6,500.00	(5,201)	78,000	11,701.00	250 6,500	478 (5,201)
Miscellaneous	0.00	0.00	0	0	0.00	0,300	(5,201)
NON-OPERATING	319,418.78	410,900	(31,014)	3,245,814	319,419	410,900	91,481
Cost of Taps and Inspections	1,771.96	2,500.00	728	19,000	1,771.96	2,500	728
Major Projects	231,742.30	350,000.00	(16,813)	2,764,214	231,742.30	350,000	(16,813)
132-151 Interconnects	1,682.75	0.00	(1,683)	0	1,682.75	0	(1,683)
WP#2 West Discharge Line	0.00	0.00	0	0	0.00	0	0
WP#2 HPT Addition	0.00	0.00	0	0	0.00	0	0
Waterline Replacement Ph. 1 Waterline Replacement Ph. 2	95,130.55 0.00	80,000.00	(15,131)	160,000	95,130.55	80,000	(15,131)
Lift Station Nos. 2 & 3 Rehab	0.00	0.00	0	1,150,000 320,000	0.00 0.00	0	0
WP#2 Partial Replat	0.00	0.00	0	0	0.00	0	0
FM 1960 Utility Relocation	0.00	150,000.00	150,000	472,270	0.00	150,000	150,000
Smart Meters	134,929.00	120,000.00	(14,929)	661,944	134,929.00	120,000	(14,929)
Engineering on Major Projects	85,904.52	58,400.00	(10,365)	462,600	85,904.52	58,400	(27,505)
132-151 Interconnects	0.00	0.00	0	0	0.00	0	0
WP#2 West Discharge Line	0.00	0.00	0	0	0.00	0	0
WP#2 HPT Addition	1,690.55	0.00	(1,691)	20,000	1,690.55	0	(1,691)
Waterline Replacement Ph. 1 Waterline Replacement Ph. 2	11,378.60	10,000.00	(1,379)	30,000	11,378.60	10,000	(1,379)
Lift Station Nos. 2 & 3 Rehab	48,710.00 0.00	25,000.00 14,400.00	(23,710) 14,400	179,000 58,600	48,710.00 0.00	25,000 14,400	(23,710)
WP#2 Partial Replat	1,965.57	3,000.00	1,034	3,000	1,965.57	3,000	14,400 1,034
FM 1960 Utility Relocation	4,020.27	5,000.00	980	180,000	4,020.27	5,000	980
Legal-FM 1960 Utility Reloc	18,139.53	1,000.00	0	12,000	18,139.53	1,000	0
TOTAL EXPENDITURES	587,410.92	696,159.00	(13,747)	6,548,763	587,410.92	696,159	108,748



HARRIS COUNTY M.U.D. # 132 Total Actuals for year end 5/31/2021 Recap of Revenues and Expenditures

REVENUES	Actuals	Forecast	Total										
	June	July	August	September	October	November	December	January	February	March	April	May	Actuals
Operating Revenue	360,465	0	0	0	0	0	0	0	0	0	0	0	360,465
Water Revenue	58,183	0	0	0	0	0	0	0	0	0	0	0	58,183
Sewer Revenue	53,004	0	0	0	0	0	0	0	0	0	0	0	53,004
Surface Water Conversion	87,420	0	0	0	0	0	0	0	0	0	0	0	87,420
Shared Lift Station (#1)	14,068	0	0	0	0	0	0	0	0	0	0	0	14,068
Penalty & Interest	99	0	0	0	0	0	0	0	0	0	0	0	99
Maintenance Taxes	0	0	0	0	0	0	0	0	0	0	0	0	0
Strategic Partnership Rev	147,691	0	0	0	0	0	0	0	0	0	0	0	147,691
Miscellaneous	0	0	0	0	0	0	0	0	0	0	0	0	0
Non-Operating Revenue	18,250	0	0	0	0	0	0	0	0	0	0	0	18,250
Taps & Inspections	2,263	0	0	0	0	0	0	0	0	0	0	0	2,263
Interest Income	15,987	0.00	0	0	0	0	0	0	0	0	0	0	15,987
Miscellaneous	0	0	0	0	0	0	0	0	0	0	0	0	0
TOTAL REVENUES	070 745												272 745
	378,715	0	0	0	0	0	0	0	0	0	0	0	378,715
TOTAL EXPENDITURES	587,411	0	0	0	0	0	0	0	0	0	0	0	587,411
Beginning Balance													
	9,207,047	8,999,584	8,999,584	8,999,584	8,999,584	8,999,584	8,999,584	8,999,584	8,999,584	8,999,584	8,999,584	8,999,584	9,207,047
SURPLUS OR (DEFICIT)	(208,696)	0	0	0	0	0	0	0	0	0	0	0	(208,696)
Deposits Received	1,871	0	0	0	0	0	0	0	0	0	0	0	1,871
Deposits Refunded	-638	0	0	0	0	0	0	0	0	0	0	0	-638
Annual Escheat Funds	0	0	0	0	0	0	0	0	0	0	0	0	0
Correct fees/exp to 2020	0	0	0	0	0	0	0	0	0	0	0	0	0
FM 1960 Utility Relocation Escrow		0	0	0	0	0	0	0	0	0	0	0	0_
Ending Cash Report Balance	8,999,584	8,999,584	8,999,584	8,999,584	8,999,584	8,999,584	8,999,584	8,999,584	8,999,584	8,999,584	8,999,584	8,999,584	8,999,584
Cash Report Balance	8,999,584	8,999,584	8,999,584	8,999,584	8,999,584	8,999,584	8,999,584	8,999,584	8,999,584	8,999,584	8,999,584	8,999,584	8,999,584
Customer Deposits On File	190,083	190,083	190,083	190,083	190,083	190,083	190,083	190,083	190,083	190,083	190,083	190,083	190,083
Operating Reserve	2,000,000	2,000,000	2,000,000	2,000,000	2,000,000	2,000,000	2,000,000	2,000,000	2,000,000	2,000,000	2,000,000	2,000,000	2,000,000
Capital Projects Reserve	6,000,000	6,000,000	6,000,000	6,000,000	6,000,000	6.000.000	6,000,000	6,000,000	6,000,000	6,000,000	6,000,000	6,000,000	6,000,000
Debt Service Reserve	0	0	0	0	0	0	0	0	0	0	0	0	0
Net Funds Available	809,501	809,501	809,501	809.501	809,501	809,501	809.501	809,501	809.501	809,501	809,501	809,501	809,501
			,	,	,			,		,	7.5		

DISTRICT CONSULTANTS		Actuals	Astrolo	A = 4 - = 1=	A =4 -=1=	A = 4 - = I=	A = 4 - = 1 = .	A -41 -	A - 4 I -	A = 4 - = 1 =	A - t l -	F	F	Total
District MANAGEMENT	EXPENDITURES	Actuals	Actuals	Actuals	Actuals	Actuals	Actuals	Actuals	Actuals	Actuals	Actuals	Forecast	Forecast	Total
Directior Fase														
Paywell fax Paywell fax														
Election Expense Comprehence Regularisation (14.6)	Payroll Tax													
Membenship Dues	Election Expense													
Insurance & Bonds		(145)	0	0	0	0	0	0	0	0	0	0	0	-145
DISTRICT CONSULTANTS 28,555 Legal Fees 3,063 0 0 0 0 0 0 0 0 0 0 3,863 Engineering Fees 1,070 Financial Advisor Fees 0 0 0 0 0 0 0 0 0 0 0 0 0 0 0 0 0 0 0		0	0	0	0	0	0	0	0	0	0	0	0	0
Legal Foss	Insurance & Bonds	0	0	0	0	0	0	0	0	0	0	0	0	0
Legal Fees	DISTRICT CONSULTANTS	28.555	0	0	0	0	0	0	0	0	0	0	0	28.555
Engineering Fees	Legal Fees										0			
Financial Advisor Press	Auditing Fees	0	0	0							0			
Accounting Fees	Engineering Fees	11,097	0	0	0	0	0	0	0	0	0	0	0	11,097
Operator 11,659 0 0 0 0 0 0 0 0 0 1,1559 Operator Fees - General 11,659 0 0 0 0 0 0 0 0 0 0 0 0 1,1559 Operator Fees - Special 0 0 0 0 0 0 0 0 0 0 0 0 0 0 0 0 1,1559 Operator Fees - Special 0 0 0 0 0 0 0 0 0 0 0 0 0 0 0 0 0 0 0		0	0	0	0	0	0	0	0	0	0	0	0	0
Operator Fees - General 11,559 0 0 0 0 0 0 0 0 0 0 0 0 0 0 0 0 0 0		1,935	0	0	0	0	0	0	0	0	0	0	0	1,935
DISTRICT OPERATIONS	The state of the s			0		1.5				7		-	-	
DISTRICT OPERATIONS 238,364 0				0					-			_		
Repairs and Maintenance 76,800 0 0 0 0 0 0 0 0 7,8,800 RAM - Water Plant 5,963 0 0 0 0 0 0 0 0 0 0 0 0 0 7,8,803 RAM - Water Distribution 33,650 0 0 0 0 0 0 0 0 0 0 0 0 0 0 0 0 33,850 RAM - Water Collection 33,650 0 0 0 0 0 0 0 0 0 0 0 0 0 0 0 0 33,850 RAM - Water Collection 0 0 0 0 0 0 0 0 0 0 0 0 0 0 0 0 0 0 0	Operator Fees - Special	0	0	0	0	0	0	0	0	0	0	0	0	0
Repairs and Maintenance 78,800 0 0 0 0 0 0 0 0 0 7,8,600 RAM - Water Distribution 33,650 0 0 0 0 0 0 0 0 0 0 0 0 0 0 0 0 5,963 RAM - Water Distribution 33,650 0 0 0 0 0 0 0 0 0 0 0 0 0 0 0 0 0 0	DISTRICT OPERATIONS	238,364	0	0	0	0	0	0	0	0	0	0	0	238,364
R&M - Water Plant	Repairs and Maintenance	78,600	0	0						0	0			
RAM Vastewater Collection 39,987 0 0 0 0 0 0 0 0 0 0 0 0 0 0 0 0 0 0 0			0	0	0	0	0	0	0	0	0	0	0	5,963
R&M Storm Water Collection 0 0 0 0 0 0 0 0 0 0 0 0 0 0 0 0 0 0 0		33,650	0	0	0	0	0	0	0	0	0	0	0	33,650
RAM - General		38,987	0	0	0	0	0	0	0	0	0	0	0	38,987
Alascocita Central Plant 36,459 0 0 0 0 0 0 0 0 0		0	0	0	0	0	0	0	0	0	0	0	0	0
Purchased Sewer Service "B"		0	0	0	0	0	0	0	0	0	0	0	0	0
Purchased Sewer Service "C" 16,767 0 0 0 0 0 0 0 0 0 0 0 0 0 1,775 Major Repairs / Aplicustements 0 0 0 0 0 0 0 0 0 0 0 0 0 0 0 0 0 0 0						_			-					
Major Repairs / Adjustments			0	0		0	0			0	0	0	0	
Shared Lift Stations Operations 0			-						_					
Bulk Water Purchased 0 0 0 0 0 0 0 0 0 0 0 0 0 0 0 0 0 0 0			-	-	-				_			-		
Laboratory Fees														
Chemicals Permits & Assessments O O O O O O O O O O O O O O O O O O O						_							1.7	
Permits & Assessments				-		-			_		-	_		
WH-CRWA Utilities 9,375 0 0 0 0 0 0 0 0 0 0 0 0 0 0 0 0 0 0 0		· ·	ŭ			0							0	
Utilities 9,375		-				_						_	_	
Office Expense, Postage 4,063 0 0 0 0 0 0 0 0 0 0 0 0 0 0 0 0 0 0							100		-	57		_	1.5	
District Communications									-					
Drainage Channel Maintenenace Miscellaneous* 0 0 0 0 0 0 0 0 0 0 0 0 0 0 0 0 0 0 0									_			_		
Miscellaneous* 0 0 0 0 0 0 0 0 0 0 0 0 0 0 0 0 0 0 0						_			_			_		
NON-OPERATING	Miscellaneous*													
Cost of Taps and Inspections 1,772 0 0 0 0 0 0 0 0 0 0 0 0 1,772 Major Repairs 231,742 0 0 0 0 0 0 0 0 0 0 0 0 0 0 0 0 0 231,742 132-151 Interconnects 1,683 0 0 0 0 0 0 0 0 0 0 0 0 0 0 0 0 0 0 0	NON-OPERATING	240 440												
Major Repairs 231,742 0 0 0 0 0 0 0 0 0 0 0 0 0 0 0 0 231,742 132-151 Interconnects 1.683 0 0 0 0 0 0 0 0 0 0 0 0 0 0 0 0 0 0 0														
132-151 Interconnects														
WP#2 Vest Discharge Line 0 <td></td> <td></td> <td></td> <td></td> <td></td> <td>_</td> <td></td> <td></td> <td></td> <td></td> <td></td> <td></td> <td></td> <td></td>						_								
WP#2 HPT Addition 0	WP#2 West Discharge Line								_					
Waterline Replacement Ph. 1 95,131 0 <	WP#2 HPT Addition	0	0			0			0		0	0		0
Lift Station Nos. 2 & 3 Rehab	Waterline Replacement Ph. 1	95,131	0	0	0	0	0		0		0	0	0	95,131
WP#2 Partial Replat 0 0 0 0 0 0 0 0 0 0 0 0 0 0 0 0 0 0 0		0	0	0	0	0	0	0	0	0	0	0	0	0
FM 1960 Utility Relocation 0 0 0 0 0 0 0 0 0 0 0 0 0 0 0 0 0 0 0		0	0	0	0	0	0	0	0	0	0	0	0	0
Smart Meters 134,929 0 0 0 0 0 0 0 0 0 0 0 0 0 0 0 134,929 Engineering on Major Repairs 85,905 0 0 0 0 0 0 0 0 0 0 0 0 0 0 0 0 85,905 132-151 Interconnects 0 0 0 0 0 0 0 0 0 0 0 0 0 0 0 0 0 0 0		0	0	0	0	0	0	0	0	0	0	0	0	0
Engineering on Major Repairs 85,905 0 0 0 0 0 0 0 0 0 0 0 0 0 0 85,905 132-151 Interconnects 0 0 0 0 0 0 0 0 0 0 0 0 0 0 0 0 0 0 0						0	_		7		0	0	0	
132-151 Interconnects						0	0			0	0	0	0	
WP#2 West Discharge Line 0 0 0 0 0 0 0 0 0 0 0 0 0 0 0 0 0 0 0												100		
WP#2 HPT Addition 1,691 0							_					1.5		
Waterline Replacement Ph. 1 11,379 0 <td< td=""><td></td><td></td><td></td><td></td><td></td><td>_</td><td></td><td></td><td>-</td><td></td><td>-</td><td>-</td><td>-</td><td></td></td<>						_			-		-	-	-	
Waterline Replacement Ph. 2 48,710 0 0 0 0 0 0 0 0 0 0 0 0 0 48,710 Lift Station Nos. 2.8.3 Rehab 0 0 0 0 0 0 0 0 0 0 0 0 0 0 0 0 0 0 0				_								_		
Lift Station Nos. 2 & 3 Rehab 0 0 0 0 0 0 0 0 0 0 0 0 0 0 0 0 0 0 0				_		-	_		_			-		
WP#2 Partial Replat 1,966 0 0 0 0 0 0 0 0 0 0 0 0 0 0 1,966 FM 1960 Utility Relocation 4,020 0 0 0 0 0 0 0 0 0 0 0 0 0 0 0 0 0 0				-	-							-		
FM 1960 Utility Relocation 4,020 0 0 0 0 0 0 0 0 0 0 0 0 4,020 Legal-FM 1960 Utility Reloc 18,140 0 0 0 0 0 0 0 0 0 0 0 0 0 0 18,140									_					
Legal-FM 1960 Utility Reloc 18,140 0 0 0 0 0 0 0 0 0 0 0 0 18,140 0 0 0 0 0 0 0 0 0 0 0 18,140 0 0 0 0 0 0 0 0 0 0 0 0 0 0 0 0 18,140 0 0 0 0 0 0 0 0 0 0 0 0 0 0 0 0 0 0									_					
TOTAL EVERNETURE						0								
TOTAL EXPENDITURES 587,411 0 0 0 0 0 0 0 0 0 0 0 587,411	5	.5,140	U	U	· ·	J	0	J	0	J	J	0	, o	
	TOTAL EXPENDITURES	587,411	0	0	0	0	0	0	0	0	0	0	0	587,411



Water District Bookkeeping

5/27/2020

Billing APRIL 2020

HARRIS COUNTY MUNICIPAL UTILITY DISTRICT # 132

PRORATA SHARE OF COSTS FOR 8411 FM 1960 E LIFT STATION #1

Billing for invoices pa	aid through cash reports for:	HC #132	HC #151	HC #153	Total	
APRIL 2020						
End of Fiscal Year 5	/31/20	2,058	380	1,292	3,729	Connections
		55.18%	10.18%	34.64%	100.00%	
	UTILITIES					CK#
3/23-4/20/20	Cavallo Energy @8411 FM1960E 5216000551	1,212.17	223.63	760.95	2,196.75	10716
	Cavallo Energy @8411 FM1960E 5216000551	0.00	0.00	0.00	0.00	
3/25-4/24/20	CenterPoint @8411 FM1960E 6989363-4	18.63	3.44	11.69	33.76	10717
	OPERATIONS					
4/1-4/30/20	Repairs and Maintenance LS1/ST	16,055.39	2,962.01	10,078.99	29,096.40	10726
4/13/2020	Mowing LS1 Stuckeys inv	110.36	20.36	69.28	200.00	
	Mowing LS1 Stuckeys inv	0.00	0.00	0.00	0.00	
	CURRENT BALANCE DUE	17,396.55	3,209.44	10,920.92	31,526.91	
				, , , , , , , , , , , , , , , , , , , ,		
	PRIOR BALANCE DUE	0.00	0.00	0.00		
	TOTAL BALANCE DUE	1	3,209.44	10,920.92		
	TOTAL BALANCE BOL	l		pd		
	and the state of t					

Please make your check payable to: Harris County MUD #132 c/o Myrtle Cruz, Inc 3401 Louisiana Street Ste 400 Houston, TX 77002-9552

If you have any questions, please don't hesitate to call or email: Karrie Kay, bookkeeper for the district 713-759-1368 x125 kay@mcruz.com

HC MUD 132 - City of Houston SPA Revenue

2013-2014 2014-2015 2015-2016 2016-2017			\$1,474,848.66 \$1,371,303.15 \$1,662,643.30 \$1,689,937.27				
2017-2018				2019-2020			
Report date	Chck date	SPA date	<u>Amount</u>	Report date	Chck date	SPA date	Amount
7/20/2017	6/8/17	Mar 2017	152,294.51	7/18/2019	6/7/19	Mar 2019	152,017.84
8/17/2017	7/7/17	Apr 2017	123,242.98	8/15/2019	7/15/19	Apr 2019	139,490.52
9/21/2017	8/11/17	May 2017	132,056.36	9/19/2019	8/8/19	May 2019	138,741.56
10/19/2017	9/15/17	June 2017	156,096.53	10/17/2019	9/16/19	June 2019	161,104.01
11/16/2017	10/9/17	July 2017	116,929.97	11/21/2019	10/10/19	July 2019	136,418.68
12/20/2017	11/14/17	Aug 2017	119,006.13	12/19/2019	11/13/19	Aug 2019	133,792.89
1/18/2018	12/12/17	Sept 2017	189,003.42	1/16/2020	12/6/19	Sep 2019	155,461.86
2/15/2018	1/8/18	Oct 2017	148,148.07	2/20/2020	1/13/20	Oct 2019	137,557.60
3/15/2018	1/31/18	Nov 2017	164,394.60	3/19/2020	2/7/20	Nov 2019	149,539.09
4/19/2018	3/9/18	Dec 2017	227,333.88	4/16/2020	3/7/20	Dec 2019	205,115.59
5/17/2018	4/9/18	Jan 2018	131,206.03	5/21/2020	4/14/20	Jan 2020	125,736.55
6/14/2018	5/10/18	Feb 2018	129,615.83	6/18/2020	5/8/20	Feb 2020	113,811.76
	Total		\$1,789,328.31		Total		\$1,748,787.95
	Total		\$1,789,328.31		Total		\$1,748,787.95
	Total		\$1,789,328.31	2020-2021	Total		\$1,748,787.95
2018-2019		SPA date		2020-2021		SPA date	
	Chck date 6/7/18	SPA date Mar 2018	Amount		Chck date 7/10/20	SPA date Mar 2020	\$1,748,787.95 <u>Amount</u> 147,691.11
2018-2019 Report date	Chck date	Mar 2018	<u>Amount</u> 177,157.32	2020-2021 Report date	Chck date		Amount
2018-2019 Report date 7/19/2018 8/16/2018	Chck date 6/7/18	Mar 2018 Apr 2018	Amount 177,157.32 132,507.43	2020-2021 Report date	Chck date		Amount
2018-2019 Report date 7/19/2018	Chck date 6/7/18 7/6/18	Mar 2018	<u>Amount</u> 177,157.32	2020-2021 Report date	Chck date		Amount
2018-2019 Report date 7/19/2018 8/16/2018 9/20/2018	Chck date 6/7/18 7/6/18 8/14/18	Mar 2018 Apr 2018 May 2018	Amount 177,157.32 132,507.43 144,374.99	2020-2021 Report date	Chck date		Amount
2018-2019 Report date 7/19/2018 8/16/2018 9/20/2018 10/18/2018 11/15/2018	Chck date 6/7/18 7/6/18 8/14/18 9/7/18	Mar 2018 Apr 2018 May 2018 Jun 2018 Jul 2018	Amount 177,157.32 132,507.43 144,374.99 158,981.06 132,991.92	2020-2021 Report date	Chck date		Amount
2018-2019 Report date 7/19/2018 8/16/2018 9/20/2018 10/18/2018	Chck date 6/7/18 7/6/18 8/14/18 9/7/18 10/10/18 11/9/18	Mar 2018 Apr 2018 May 2018 Jun 2018 Jul 2018 Aug 2018	Amount 177,157.32 132,507.43 144,374.99 158,981.06 132,991.92 132,986.54	2020-2021 Report date	Chck date		Amount
2018-2019 Report date 7/19/2018 8/16/2018 9/20/2018 10/18/2018 11/15/2018 12/13/2018	Chck date 6/7/18 7/6/18 8/14/18 9/7/18 10/10/18	Mar 2018 Apr 2018 May 2018 Jun 2018 Jul 2018	Amount 177,157.32 132,507.43 144,374.99 158,981.06 132,991.92	2020-2021 Report date	Chck date		Amount
2018-2019 Report date 7/19/2018 8/16/2018 9/20/2018 10/18/2018 11/15/2018 12/13/2018 1/17/2019 2/21/2019	Chck date 6/7/18 7/6/18 8/14/18 9/7/18 10/10/18 11/9/18 12/10/18	Mar 2018 Apr 2018 May 2018 Jun 2018 Jul 2018 Aug 2018 Sept 2018	Amount 177,157.32 132,507.43 144,374.99 158,981.06 132,991.92 132,986.54 147,739.96	2020-2021 Report date	Chck date		Amount
2018-2019 Report date 7/19/2018 8/16/2018 9/20/2018 10/18/2018 11/15/2018 12/13/2018 1/17/2019	Chck date 6/7/18 7/6/18 8/14/18 9/7/18 10/10/18 11/9/18 12/10/18 1/9/19	Mar 2018 Apr 2018 May 2018 Jun 2018 Jul 2018 Aug 2018 Sept 2018 Oct 2018	Amount 177,157.32 132,507.43 144,374.99 158,981.06 132,991.92 132,986.54 147,739.96 145,314.89	2020-2021 Report date	Chck date		Amount
2018-2019 Report date 7/19/2018 8/16/2018 9/20/2018 10/18/2018 11/15/2018 12/13/2018 1/17/2019 2/21/2019 3/21/2019 4/18/2019	Chck date 6/7/18 7/6/18 8/14/18 9/7/18 10/10/18 11/9/18 12/10/18 1/9/19 2/7/19	Mar 2018 Apr 2018 May 2018 Jun 2018 Jul 2018 Aug 2018 Sept 2018 Oct 2018 Nov 2018 Dec 2018	Amount 177,157.32 132,507.43 144,374.99 158,981.06 132,991.92 132,986.54 147,739.96 145,314.89 129,390.52 196,350.53	2020-2021 Report date	Chck date		Amount
2018-2019 Report date 7/19/2018 8/16/2018 9/20/2018 10/18/2018 11/15/2018 12/13/2018 1/17/2019 2/21/2019 3/21/2019 4/18/2019 5/16/2019	Chck date 6/7/18 7/6/18 8/14/18 9/7/18 10/10/18 11/9/18 12/10/18 1/9/19 2/7/19 3/7/19 4/4/19	Mar 2018 Apr 2018 May 2018 Jun 2018 Jul 2018 Aug 2018 Sept 2018 Oct 2018 Nov 2018 Dec 2018 Jan 2019	Amount 177,157.32 132,507.43 144,374.99 158,981.06 132,991.92 132,986.54 147,739.96 145,314.89 129,390.52 196,350.53 113,547.83	2020-2021 Report date	Chck date		Amount
2018-2019 Report date 7/19/2018 8/16/2018 9/20/2018 10/18/2018 11/15/2018 12/13/2018 1/17/2019 2/21/2019 3/21/2019 4/18/2019 5/16/2019 6/20/2019	Chck date 6/7/18 7/6/18 8/14/18 9/7/18 10/10/18 11/9/18 12/10/18 1/9/19 2/7/19 3/7/19	Mar 2018 Apr 2018 May 2018 Jun 2018 Jul 2018 Aug 2018 Sept 2018 Oct 2018 Nov 2018 Dec 2018	Amount 177,157.32 132,507.43 144,374.99 158,981.06 132,991.92 132,986.54 147,739.96 145,314.89 129,390.52 196,350.53	2020-2021 Report date 7/16/2020	Chck date		Amount

\$11,628,754.57

Total Collected

HC MUD 132 TexStar Logic Rate Sheet

LOGIC.ORG
Report date

Report date	Rate	Net.Asset.Value.	Deposits	Withdrawals	Account Balance	Market Balance
5/31/2016	0.5496	1.000086	\$0.00	\$0.00	\$0.00	\$0.00
6/30/2016	0.5640	1.000142	\$0.00	\$0.00	\$0.00	\$0.00
7/31/2016	0.5740	1.000380	\$2,150,000.00	\$0.00	\$2,150,000.00	\$2,150,817.00
8/31/2016	0.6218	1.000350	\$1,504.84	\$0.00	\$2,151,504.84	\$2,152,257.87
9/30/2016	0.7248	1.000310	\$1,281.69	\$0.00	\$2,152,786.53	\$2,153,453.89
10/31/2016	0.8112	1.000469	\$0.00	\$0.00	\$2,152,786.53	\$2,153,796.19
11/30/2016	0.8364	1.000251	\$1,483.21	-\$377,981.89	\$1,776,287.85	\$1,776,733.70
12/31/2016	0.8791	1.000251	\$2,757.88	\$0.00	\$1,779,045.73	\$1,779,492.27
1/31/2017	0.9642	1.000225	\$0.00	\$0.00	\$1,779,045.73	\$1,779,446.02
2/28/2017	0.9716	1.000157	\$401,456.79	\$0.00	\$2,180,502.52	\$2,180,844.86
3/31/2017	1.0089	1.000063	\$3,324.68	\$0.00	\$2,183,827.20	\$2,183,964.78
4/30/2017	1.0739	1.000059	\$0.00	\$0.00	\$2,183,827.20	
5/31/2017	1.0761	1.000019	\$3,925.22	\$0.00	\$2,187,752.42	\$2,183,956.05
6/30/2017	1.1333	1.000000	\$2,037.89	\$0.00	\$2,189,790.31	\$2,187,793.99
7/31/2017	1.2408	1.000000	\$0.00	\$0.00	\$2,189,790.31	\$2,189,790.31
8/31/2017	1.2660	1.000850	\$402,307.54	\$0.00		\$2,189,790.31
9/30/2017	1.2827	1.000030	\$2,495.69	\$0.00	\$2,592,097.85	\$2,594,301.13
10/31/2017	1.2845	1.000011	\$722,735.38	\$0.00	\$2,594,593.54	\$2,594,671.38
11/30/2017	1.2913	1.069500	\$5,873.02	\$0.00	\$3,317,328.92	\$3,317,365.41
12/31/2017	1.3784	1.176200	\$0.00	\$0.00	\$3,323,201.94	\$3,554,164.47
1/31/2018	1.5224	1.177000	\$1,203,890.35	\$0.00	\$3,323,201.94	\$3,908,750.12
2/28/2018	1.5898	1.170000	\$4,963.47	\$0.00	\$4,527,092.29	\$5,328,387.63 \$5,328,505.04
3/31/2018	1.7228	1.290000	\$5,527.08	\$0.00	\$4,532,055.76	\$5,302,505.24
4/30/2018	1.9293	1.280000	\$6,639.38	\$0.00	\$4,537,582.84	\$5,853,481.86
5/31/2018	2.0273	1.290000	\$7,205.52		\$4,544,222.22	\$5,816,604.44
6/30/2018	2.1078	1.300000	\$15,735.01	\$0.00 \$0.00	\$4,551,427.74	\$5,871,341.78
7/31/2018	2.1750	1.300000	\$1,000,000.00		\$4,567,162.75	\$5,937,311.58
8/31/2018	2.1730	1.300000		\$0.00	\$5,567,162.75	\$7,237,311.58
9/30/2018	2.2112	1.300000	\$16,925.13	\$0.00	\$5,584,087.88	\$7,259,314.24
10/31/2018	2.3320	1.300000	\$8,517.48 \$11,076.96	\$0.00	\$5,592,605.36	\$7,270,386.97
11/30/2018	2.4072	1.300000		\$0.00	\$5,603,682.32	\$7,284,787.02
12/31/2018	2.4805	1.300000	\$0.00	\$0.00	\$5,603,682.32	\$7,284,787.02
1/31/2019			\$22,914.14	\$0.00	\$5,626,596.46	\$7,314,575.40
2/28/2019	2.5949	1.300000	\$12,399.38	\$0.00	\$5,638,995.84	\$7,330,694.59
	2.6090	1.300000	\$11,285.84	\$1,300,000.00	\$6,950,281.68	\$9,035,366.18
3/31/2019 4/30/2019	2.6015	1.300000	\$13,621.30	\$246,381.64	\$7,210,284.62	\$9,373,370.01
5/31/2019	2.5838	1.300000 1.300000	\$0.00	\$0.00	\$7,210,284.62	\$9,373,370.01
6/30/2019	2.5410		\$30,905.73	\$0.00	\$7,241,190.35	\$9,413,547.46
	2.4927	1.300000	\$14,833.27	\$0.00	\$7,256,023.62	\$9,432,830.71
7/31/2019	2.4550	1.300000	\$15,129.11	\$0.00	\$7,271,152.73	\$9,452,498.55
8/31/2019 9/30/2019	2.2952	1.300000	\$263,331.27	\$0.00	\$7,534,484.00	\$9,794,829.20
	2.1733	1.300000	\$13,907.47	\$0.00	\$7,548,391.47	\$9,812,908.91
10/31/2019	2.0578 1.8429	1.300000	\$13,192.73	\$0.00	\$7,561,584.20	\$9,830,059.46
11/30/2019		1.300000	\$498,433.72	\$0.00	\$8,060,017.92	\$10,478,023.30
12/31/2019 1/31/2020	1.8173	1.300000	\$262,647.24	\$0.00	\$8,322,665.16	\$10,819,464.71
2/29/2020	1.7978	1.300000	\$25,247.89	-\$380,000.00	\$7,967,913.05	\$10,358,286.97
3/31/2020	1.7619	1.300000	\$11,519.77	\$0.00	\$7,979,432.82	\$10,373,262.67
	1.4261	1.300000	\$9,663.91	-\$500,000.00	\$7,489,096.73	\$9,735,825.75
4/30/2020	1.0562	1.300000	\$252,785.07	-\$365,000.00	\$7,376,881.80	\$9,589,946.34
5/31/2020	0.8116	1.300000	\$257,981.53	-\$650,000.00	\$6,984,863.33	\$9,080,322.33
6/30/2020	0.6260	1.300000	\$3,792.41	-\$265,000.00	\$6,723,655.74	\$8,740,752.46

INVESTMENT REPORT, AUTHORIZATION AND REVIEW

Report for

Harris County MUD #132 AAAm Prepared for the reporting period ("Period") from

6/1/2020

to

6/30/2020

700111									
Investment Pools	Rate	Beginning Value for Period		Gain (Loss) to	Deposits or	Ending Value for Period		eriod	
fund		Book	N.A.V.	Market	Market Value	(Withdrawals)	Book	N.A.V.	Market
OP Logic (TexStar)	0.6260%	6,984,863.33	1.30000	9,080,322.33	0.00	(261,207.59)	6,723,655.74	1.30000	8,740,752.46
	0.6260%	6,984,863.33		9,080,322.33	0.00	(261,207.59)	6,723,655.74		8,740,752.46

Certificates of Deposits		Purchase	Term in	Begin Value	Interest accrued	Deposits or	Ending Value	Date of	Date of
fund		Value	Days	for Period	this period	(Withdrawals)	for Period	Purchase	Maturity
OA Spirit of Texas	1.80%	240,000.00	366	241,207.23	355.07	0.00	241,562.30	2/20/2020	2/20/2021
OA Veritex Bank	1.80%	240,000.00	366	241,207.23	355.07	0.00	241,562.30	2/20/2020	2/20/2021
OA Texas Exchange Bank	2.26%	240,000.00	182	241,456.31	445.81	0.00	241,902.12	2/24/2020	8/24/2020
OA Wallis State Bank	1.10%	240,000.00	365	240,614.79	216.99	0.00	240,831.78	3/8/2020	3/8/2021
OA Central Bank	2.10%	240,000.00	366	243,742.03	414.25	0.00	244,156.27	9/4/2019	9/4/2020
OA Austin Capital was Libertab	2.05%	240,000.00	366	243,585.53	404.38	0.00	243,989.92	9/9/2019	9/9/2020
OA ICON Bank	2.75%	240,000.00	366	246,057.53	545.05	(246,602.58)	0.00	7/2/2019	7/2/2020
OA Texan Bank	0.65%	240,000.00	365	0.00	(27.34)	240,000.00	239,972.66	7/8/2020	7/8/2021
OA Allegiance Bank	2.25%	240,000.00	366	244,837.81	443.84	(245,281.64)	0.00	7/10/2019	7/10/2020
OA Allegiance Bank	0.50%	240,000.00	182	0.00	(29.59)	245,281.64	245,252.05	7/10/2020	1/8/2021
	2.1172%	1,440,000.00	366	978,222.90	1,750.58	(6,602.58)	973,370.91		367
total investments	0.8797%	8,424,863.33	366	10,058,545.23	1,750.58	(267,810.17)	7,697,026.65	wam:	48

Compliance Statement.

The investments (reported on above) for the Period are in compliance with the investment strategy expressed

in the District's Investment Policy and the Public Funds Investment Act.

Review.

This report and the District's Investment Policy are submitted to the Board for its review and to make any changes thereto as determined by the Board to be necessary and prudent for the management of District funds.

Signatures.

Myrtle Cruz, Inc. Vinvest.xls version 2.4

Investment Officer

(please sign & date)

Mary Jarmon - Recent PFIA Training Date: 10/2019

Karrie

Karrie Kay





Harris County MUD 132
Operations Report for the month of
June 2020
7/16/2020

Allen Jenkins Senior Account Manager

Executive Summary

Previous Meeting Action Item Status

Item	Location	Description	Status
AMR meter change out		256 5/8 shipped on 6/18 64 left in stock 96 1-inch shipped 6/24 18 left in stock changed out 1160 as of 7/13	
Delinquent Process during COVID-19 Pandemic		Delinquent letters,tags Disconnections and penalties	
Repair LP # 1	LS # 1	Broken shaft and impeller	In shop

Current Items Requiring Board Approval

Request	Location	Description	Est. Cost

Compliance Summary

- Water Distribution -- Monthly Bacteriological Samples were taken throughout the district. All came back compliant (no coliform found; no E. coli found).
- Current Annual Avg. CL2 Res. 2.00 Mg/l
- Wastewater Collection All Compliant

Operations Summary:

- Potable Water Production
- Total water Billed for the month 28,214,000
- Total water Pumped for the month 32,954,000
- Accountability 89.6%

- Potable Water Distribution
- Repaired 1 water line leak
- Performed 6 Level and sods
- Performed Fire Hydrant PM
- Sanitary Sewer Collection
- Removed a sewer stoppage at 8511 Pines Place
- Purchased and Applied degreaser for the sewer lines
- Builder Services / Inspection
- Customer Care
- Delinquent letters mailed 116
- Delinquent Tags Hung 0
- Disconnects for non-Payment 0
- There are no Accounts for Consideration to write offs this month
- There are 3 accounts for Consideration to send to Collections totaling \$ 634.26



2,185.42

OPERATIONS EXPENSES:		June 2020	1 MONTH YTD
BASIC OPERATIONS		\$11,137.50	\$11,137.50
POSTAGE, MAILING, COPIES, ETC.		3,605.00	3,605.00
WATER TAPS NO.	0 RESIDENTIAL, 0 COMMERCIA	AL 0.00	0.00
SEWER TAPS NO.	1 RESIDENTIAL, 0 COMMERCIA	AL 50.00	50.00
WATER PLANT MAINTENANCE		5,963.48	5,963.48
WATER LINE MAINTENANCE		57,500.16	57,500.16
SEWER LINE MAINTENANCE/DRAII	NAGE DITCH	6,110.93	6,110.93
TEMPORARY METER		0.00	0.00
BUILDER LOT INSPECTION		0.00	0.00
LIFT STATION MAINTENANCE		34,597.97	34,597.97
ADMINISTRATIVE		521.85	521.85
CREDIT MEMO		0.00	188.09
TOTAL AMOUNT INVOICED		\$119,486.89	\$119,298.80
MAINTENANCE COSTS FOR LIFT S	TATION NUMBER 1	\$31,306.70	\$31,306.70
		+,	+,
BUILDER DAMAGES	CURRENT 30-60 DAY	S 60-90 DAYS	OVER 90 DY
CITY OF HOUSTON	\$0.00 \$0.00	0 \$0.00	\$16,369.06
SHAW DRILLING	\$0.00 \$0.00		\$6,518.49
SHAW DIVILLING	\$0.00 \$0.00		\$0.00
	\$0.00 \$0.00		\$0.00
	\$0.00 \$0.00		\$0.00
	φυ.υυ ψυ.υν	J ψυ.ου	ψυ.υυ
TAP ACTIVITES			
WATER TAP FEES	0 RESIDENTIAL, 0 COMMER	·	\$0.00
SEWER TAP FEES	0 RESIDENTIAL, 0 COMMER		\$0.00
OTHER FEES/TEMP MTR	0 RESIDENTIAL, 0 COMMER		\$0.00
ASSESSMENT FEES/BUILDER DEP		0.00	\$0.00
ENDING NUMBER OF WATER CON		1745	
ENDING NUMBER OF WATER CON		198	
ENDING NUMBER OF SEWER CON	NECTIONS		1822
WATER BILL RECEIVABLES			
30 DAY			\$10,299.91
60 DAY			3,945.39

WATER PLANT OPERATIONS:

90 DAY

	BEGINNING	ENDING	GALLONS	GALLONS
TOTAL WATER PUMPED	5/28/2020	6/25/2020	32,954,000	32,954,000
AMOUNT FLUSHED & WATER BRE	AKS & 151 Intercon	nect	1,342,000	1,342,000
AMOUNT BILLED			28,214,000	28,214,000
ESTIMATED INTERCONNECTION L	ISAGE THIS PERIC	D FROM 152	0	0
PERCENT BILLED VS. PUMPED (IN	CLUDES INTERCO	NN)	89.69%	89.69%
GALLONS COMMERCIAL, APARTM	ENTS, IRRIGATION	١	9,457,000	9,457,000
GALLONS RESIDENTAIL			18,757,000	18,757,000

HARRIS COUNTY MUNICIPAL UTILITY DISTRICT NO. 132 MAJOR MAINTENANCE SUMMARY June 2020



LIFT STATION MAINTENANCE

1. Cleaned Lift Station 1 on May 13, 2020 per preventative maintenance schedule.

Cost: \$28,540.67

2. Cleaned Lift Station 2 on May 28, 2020 per preventative maintenance schedule.

Cost: \$1,454.33

3. Cleaned Lift Station 3 on May 28, 2020 per preventative maintenance schedule.

Cost: \$1,371.63

4. Performed six-month preventative maintenance on Lift Station 1 check valve on June 25, 2020.

Cost: \$668.77

5. Disassembled and cleaned check valve 1 at Lift Station 1 on June 26, 2020. Reassembled and placed back in service.

Cost: \$1,279.05



SEWER LINE MAINTENANCE

1. Jet the sewer main at 8511 Pines Place on June 2, 2020 to remove stoppage.

Cost: \$1,074.98

2. Purchased degreaser for the sanitary sewer mains in the district on June 12, 2020.

Cost: \$902.88



WATER LINE MAINTENANCE

1. Performed audit of backflow preventers in the district on June 10, 2020.

Cost: \$1,016.94

2. Investigated and exposed a water leak into the drain at 7514 Pinehurst Shadow on June 4, 2020. Backfilled and cleaned the area.

Cost: \$536.11

3. Performed annual fire hydrant preventative maintenance on June 10, 2020.

Cost: \$6,307.26

4. Leveled the area and replaced the sod and section of driveway at 7811 Tamarron Court on May 20, 2020 after repairs.

Cost: \$5,302.00

5. Replaced a section of the driveway at 8503 Pines Place on May 21, 2020 after repairs.

Cost: \$1,487.20

6. Leveled the area and replaced the sod at 20080 Sunny Shores on May 27, 2020 after water line repairs.

Cost: \$919.36

7. Hauled in sand and leveled the area at 8247 Magnolia Glen on May 28, 2020 after repairs.

Cost: \$616.60

8. Relocated the water meter at 7543 FM 1960 East on May 29, 2020.

Cost: \$4,200.00

9. Leveled the area and replaced the sod at 19510 Sweetgum Forest on June 11, 2020 after water line repairs.

Cost: \$589.60

10. Leveled the area and replaced the sod at 8407 Pine Shores on June 19, 2020 after water line repairs.

Cost: \$954.19



WATER PLANT MAINTENANCE

1. Performed three-month preventative maintenance at Water Plant 1 on June 17, 2020.

Cost: \$564.03

2. Performed three-month preventative maintenance at Water Plant 2 on June 17, 2020.

Cost: \$562.59

3.	Calibrated the mechanical gauge to match hydro range at Water Plant 2 on June 2, 2020. Cost: \$564.86
4.	Investigated and monitored the low gst at Water Plant 1 on June 10, 2020 after resetting the alarm. Cost: \$1,509.07
5.	
	Cost: \$508.83
6.	Supplied and delivered drip oil to Water Plant 1 on June 19, 2020. Cost: \$500.56
1.	ADMINISTRATIVE MAINTENANCE There are no major maintenance items to report this month.
	REQUEST BEING PRESENTED
	<u>PENDING</u>

HARRIS COUNTY MUNICIPAL UTILITY DISTRICT NO. 132 HISTORICAL MAJOR MAINTENANCE SUMMARY Jun-20

REPAIR	WATER PLANT #1	
DATE	DESCRIPTION	COST
	INSTALLED SECURITY SYSTEM	\$1,680.12
	REPAIR LEAK ON PO4 PUMP	\$685.36
	REPLACED BP3 OVERLOAD RELAY	\$740.74
	REPLACED MERCOID SWITCH REPLACED AIR LINE	\$975.87 \$600.49
	INSTALLED WELL LOANER MOTOR	\$1,320.23
Nov-15	REPAIRED WELL 1	\$53,468.64
	WASHED AND CLEANED HPT	\$1,007.26
	INSTALLED WIRELESS PHONE SERVICE	\$741.03
	WIRED IN BOOSTER PUMP 1 INSTALLED ALTITUDE GAUGE	\$549.83 \$591.72
	REPLACED 12" CHECK VALVE	\$3,424.14
Aug-16	INSTALL AUTO DIALER LOANER	\$942.36
	CLEAN GST 1	\$15,892.56
	REPAIRED ATS	\$4,949.32
	ANNUAL WELL TEST REPAIRED AUTO DIALER	\$550.00 \$1,615.31
	REPLACED SOIL AND SEED	\$1,354.62
	REMOVED MANWAY	\$546.88
Mar-17	CLEANED THE GST AND HPT	\$2,254.55
Apr-17	REPAIRED BLEACH TANK DISPLAY	\$727.59
Apr-17	CONNECTED AIR COMPRESSOR TO HPT	\$1,504.71
	REMOVED MANWAY	\$559.50
	REPAIRED BLEACH LINE CLEANED THE GST	\$667.10 \$4,770.49
	REINSTALLED MANWAY	\$769.91
	CLEANED GST AND HPT	\$6,234.49
	REPLACED BP CONTACTS & WP2	\$6,923.54
	REMOVED MANWAY	\$671.69
	CLEANED THE GST REPLACED WELL MOTOR	\$1,782.73
	REMOVED MANWAY	\$42,445.70 \$559.82
	CLEANED GST 1, HPT 1 AND 3	\$3,054.39
	CLEANED WELL CONTACT	\$908.26
	REPAIRED HOA BP3	\$624.88
	REINSTALLED MANWAY	\$873.74
	REPLACED GASKET, REINSTALLED MANW	\$1,357.94
	REPLACED BATTERIES REINSTALLED MANWAY	\$585.43 \$891.83
	REPLACED MANWAY GASKET	\$858.36
	REMOVED MANWAY GST 2	\$836.65
Jun-18	CLEANED GST 2	\$5,101.70
	REINSTALLED MANWAY	\$582.67
	REPLACED AIR CONDITIONER	\$1,117.29
	REPLACED AIR COMPRESSOR BELT REPLACED BP2 PACKING	\$2,257.20 \$647.68
	REPAIRED LEAKING AIR RELEASE VALVE	\$613.61
	REPLACED SOFT START	\$10,621.02
	REPLACED AIR RELEASE VALVE	\$579.31
	REPAIRED WELL MOTOR	\$29,801.20
	REPLACED HOA SWITCH	\$877.35
	REPLACED BLEACH PUMP REPLACED AC PRESSURE SWITCH	\$2,400.00 \$1,031.91
	INSTALLED BACKUP BLEACH PUMP	\$1,031.91 \$2,400.00
	REPLACED SOIL FROM BLEACH LEAK	\$2,453.95
Oct-19	ADJUST A/C BELT	\$732.37
	CALIBRATE PLC	\$2,878.74
	REPLACE A/C BELT	\$1,274.35
	WELL TESTING	\$1,210.00
	REPLACED GENERATOR BATTERIES REPLACED BP4MOTOR	\$1,147.01 \$17,385.50
	REPAIRED GENERATOR EXHAUST	\$3,755.30
	PURCHASED BLEACH PUMP ROLLER	\$1,949.24
	SEALED WELL BASE	\$617.11
Jun-20	REPAIRED BULK HEAD	\$508.83
	TOTAL	\$263,443.12

REPAIR	WATER PLANT #2	
DATE	DESCRIPTION	COST
	INSTALLED SECURITY SYSTEM	\$1,321.
	REPLACED HPT PRESSURE SWITCH	\$716.
	REPLACE VENT SCREEN ON GST 2	\$523.
	TIGHTENED WELL PHASE CONNECTIONS	\$566.
	RESET SOFT START	\$1,287.
	REPLACED BOOSTER PUMP 2 BREAKER REPLACED WELL MOTOR	\$5,977. \$32,302.
	REMOVED MANWAY	\$538.
	REPAIRED WELL METER	\$4,364.
	CLEANED HPT	\$815.
	REPAIRED BOOSTER PUMP MOTOR 1	\$4,199.
	REPLACED GENERATOR TRANSFER SWITCH	\$18,063.
	REPLACED OVERLOAD BLOCK	\$1,039.
	ANNUAL WELL TEST	\$550.
	PULLED BOOSTER PUMP MOTOR 3	\$517.
	DEWIRED AND WIRED BP MOTOR 3 REPAIRED BP MOTOR 3	\$1,493. \$5,696.
	REPLACED HPT PROBES	\$967.
	PULLED BP2 MOTOR	\$1,196.
	REINSTALLED BP MOTOR 1	\$3,631.
May-17	INVESTIGATED GENERATOR TRANSFER	\$559.
	CHECKED IN WATER PLANT 1 AND 2	\$509.
Sep-17	REINSTALLED MANWAY	\$615.
	CLEANED AND REINSTALL MANWAY GST	\$1,103.
	VACTORED AND CLEANED GST	\$3,995.
	INSTALL/REMOVE TEMP WIRING	\$577.
	REPLACE CHEMICAL ROOM BREAKER	\$716.
	INSTALLED LOANER BREAKER	\$1,742.
Apr-18	REPLACED BOLTS ON SECURITY LIGHT POLE	\$846. \$4,790.
May-18	PUCHASED CONTROL TRANSFORMER REPLACED BOOSTER PUMP 3 STARTER	\$4,790.
	REPLACED SITE GLASS AND SUPPORTS	\$736.
Sep-18	REPLACED BP MOTOR 1	\$5,992.
	REPAIR BP2	\$5.041.
	REPLACED 12" GATE VALVE	\$3,749.
Dec-18	INSTALLED LEVEL TRANSDUCER	\$1,146.
	REINSTALLED MANWAY	\$1,063.
	SET GST CONTROLS	\$612.
	REPLACED WELL MOTOR CONTACTS	\$1,637.
	PURCHASED AIR RELEASE VALVE	\$2,490.
	REINSTALLED GST 2 MANWAY GLEANED GST 2	\$859. \$4,950.
	CLEANED AIR RELEASE VALVE	\$951.
	REPLACED TIMER	\$1,015.
Jun-19	REPLACED BLEACH PUMP	\$2,400.
	REPLACED LEAKING BLEACH PIPE	\$617.
Jul-19	INSTALLED BACKUP BLEACH PUMP	\$2,400.
Jul-19	INSTALLED BACKUP BLEACH PUMP	\$2,400.
	ADJUSTED MILTRONIICS	\$1,123.
	REPAIR AIR RELEASE VALVE	\$543.
	REPAIRED LIGHTS/SECURITY	\$840.
	REPAIRED AIR RELEASE VALVE	\$3,462.
	REPLACED BLEACH PUMP TUBE INSTALL SURGE PROTECTION	\$873. \$2,964.
	REPAIR LIGHTS	\$2,964.
	REPLACED GST LEVEL GAUGE	\$3,365.
	REPLACED GENERATOR BATTERIES	\$698.
	REPLACED LED LIGHTS	\$1,452
	TOTAL	\$160,421.

	LIFT STATION #1	
REPAIR DATE	DESCRIPTION	COST
		\$1,288.0
	INSTALLED SECURITY SYSTEM	
	REPLACED GENERATOR BATTERIES	\$667.0
	RESET GENERATOR ANNUCIATOR	\$610.5
	RESET LIFT PUMP 3 MONITORED LIFT STATION	\$1,482.4
		\$3,005.9
	FABRICATED PANEL	\$830.6
	INSTALLED BATTERY CHARGER	\$555.1
	DERAGGED LIFT PUMPS	\$2,080.8
	REPLACED NATURAL GAS LINE	\$1,130.4
	MODIFIED CHECK VALVE	\$756.5
	REINSTALLED LP3	\$1,629.1
	CLEANED LIFT STATION	\$28,429.5
	CLEANED LP 1	\$1,402.6
	CLEANED BOTH LPS	\$2,012.4
	PURCHASE LIFT PUMPS	\$85,987.5
	PULL AND CLEAN LIFT PUMPS	\$1,903.7
Aug-16	INSTALL LP 3	\$1,280.7
	REPLACED BREAKERS AND OVERLOADS	\$6,292.4
	PULL AND CLEAN LP 1 AND 2	\$918.1
Aug-17	CLEANED LIFT STATION AFTER HURRICANE	\$9,682.8
Aug-17	REPLACED RELAYS	\$601.4
Sep-17	REPLACED VENT	\$2,133.5
Sep-17	REPLACED GENERATOR BATTERIES	\$1,091.7
Feb-18	PULLED AND CLEANED LIFT PUMPS	\$1,112.3
	PULLED AND CLEANED LIFT PUMPS	\$847.7
Jul-18	PULLED AND CLEANED LIFT PUMPS	\$955.0
Aug-18	REAPRIED GUIDE RAILS	\$1.067.0
Sep-18	PULL LP2	\$1,102,0
	REPLACE DAMPENER	\$916.2
Oct-18	CLEANED LIFT STATION	\$5,459,6
Nov-18	REPLACED SURGE PROTECTION	\$1,088.4
	INSTALLED CONTROL PANEL EXHAUST FAN	\$2,303.9
	REPAIRED RAILS	\$2,661.1
	INSTALLED SOFT START	\$2,792.4
	REPAIRED LIFT PUMP 2	\$17,500.5
	WIRED IN AND TESTED LP2	\$566.8
	PULLED LP 1	\$989.5
	PURCHASED GUIDE RAIL BRACKET	\$825.0
	REPAIRED LP 1	\$18,168,4
	REPAIRED MIXER PUMPS	\$1,531.6
	PULL LP 3	\$516.4
	CLEANED LIFT STATION DUE TO GREASE	\$25,808.1
	REPLACED GENERATOR BATTERIES	\$643.6
	REPLACED LP3 CONTACTS	\$1.722.8
	PULL LP 2	\$1,722.0
	WIRE IN AND TEST LP2	\$1,053.7
	PICK UP/DELIVER MIXERS	\$1,071.0
	REPAIRED LP2 CHECK VALVE	
	ADDITIONAL LS CLEANING	\$2,761.3 \$6.068.0
	REPAIRED GUIDE RAIL	\$5,824.5
	REPLACE AUTO DIALER KEYPAD	\$1,622.7
	PURCHASED/INSTALLED MIXERS	\$22,241.9
	CLEANED LIFT PUMPS	\$1,176.3
	REPAIRED 2* AIR RELEASE VALVE	\$509.1
	DEWIRED LP 1	\$1,186.2
	PULL AND CLEAN LP 1 AND 2	\$1,182.9
	INSTALL SPARE LP	\$1,075.1
Jun-20	CLEANED CHECK VALVE 1	\$1,279.0
	TOTAL	\$291,940.9
	I O I ME	

LIFT STATION #2				
REPAIR DATE	DESCRIPTION	COST		
Ans 16 DE	RAGGED PUMPS	\$1,392,91		
	TALLED NEW CABLE HOLDERS	\$1,073.97		
	ANED LIFT STATION	\$859.60		
	POWER/TRANSFER SWITCH GLITCH	\$1,463.09		
	ANED ATS AFTER HURRICANE	\$582.88		
Apr-18 PUI		\$715.18		
	PLACED LP3	\$12,164.02		
Jun-18 CLE	ANED LIFT STATION	\$2,246.24		
	PLACED GENERATOR	\$37,950.00		
Dec-18 REI	PLACED LP2 IMPELLER	\$3,968.13		
Dec-18 REI	PLACED LP1 IMPELLER	\$3,982.48		
Jan-19 REI	PLACED LP 1 HANDLE	\$715.74		
May-19 CLE	ANED LIFT STATION	\$2,020.88		
Dec-19 PUI	L AND CLEAN LP1	\$563.98		
Dec-19 UPI	DATE DIALER	\$537.73		
TO.	ΓAL.	\$70,236.83		

Feb-16 REPLACED CONTACTS ATS \$649.22		LIFT STATION #3	
Jan-15 INSTALLED SECURITY SYSTEM \$1,311.01			
Feb-15 REPLACED CONTACTS ATS \$649.22	DATE	DESCRIPTION	COST
Nov-15 REPAIRED LP1 \$5,357.86	Jan-15	INSTALLED SECURITY SYSTEM	\$1,311.01
Mar-16 REPAIRED GATE	Feb-15	REPLACED CONTACTS ATS	\$649.23
Oct-16 CLEANED LS \$975.38 May-17 CLEANED LF STATION \$803.13 May-17 PULLED AND INSPECT LP3 \$550.62 May-17 PULLED AND INSPECT LP3 \$550.62 May-17 PULLED AND CLEANED LP3 \$560.62 Sep-17 REPLACED POWER SUPPLY \$1,224.55 Sep-17 REPLACED MERCOLD SWITCH \$560.33 Sep-17 REPLACED MERCOLD SWITCH \$560.33 Sep-17 BYPASSED PUMP SET FOINTS \$700.55 Sep-17 BYPASSED PUMP SET FOINTS \$700.55 APT-18 REPLACED ATTO BLACE AND \$500.00 APT-18 REPLACED ATTO BLACE AND \$500.00 APT-18 REPLACED ATTO BLACE AND \$100.00 APT-18 REPLACED ATTO BLACE AND \$100.00 APT-18 REPLACED GENERATOR \$1,300.00 APT-19 REPLACED GENERATOR \$3,500.00 APT-19 REPLACED GENERATOR \$3,500.00 APT-19 REPLACED ATTO \$100.00 APT-19 REPLACED ATT	Nov-15	REPAIRED LP1	\$5,357.65
Mg-71 CLEANED LIFT STATION			\$534.60
Aug-17 PULLED AND INSPECT LP3 \$550.65 Aug-17 PULLED AND ICRAPED LP3 \$580.35 Sep-17 REPLACED POWER SUPPLY \$1,224.55 Sep-17 REPLACED MENOLED SWITCH \$569.33 Sep-17 REPLACED MENOLED SWITCH \$569.33 Sep-17 REPLACED ANTO BUILDER \$22.77% April 8 REPLACED ANTO BUILDER \$22.77% April 8 REPLACED ANTO BUILDER \$22.77% April 8 REPLACED ANTO BUILDER \$369.55 Sep-18 REPLACED ANTO BUILDER \$369.55 Sep-18 REPLACED ANTO BUILDER \$369.55 Sep-18 REPLACED GENERATOR \$1,332.7 Sep-18 REPLACED GENERATOR \$37.39.00 Jan-19 REPLACED FLOODED EQUIPMENT \$8,500.00 Jan-19 REPLACED FLOODED EQUIPMENT \$8,500.00 April-19 REPLACED ANTOLED SUPPLIES \$350.00 Sep-18 REPLACED FLOODED EQUIPMENT \$8,500.00 April-19 REPLACED FLOODED EQUIPMENT \$7.30 Sep-18 REPLACED FLOODED EQUIPMENT \$7.30 SEP18 FLOODED EQUIPM			
Aug-17 PULLED AND CLEANED LP3 \$880.33 Sep-17 REPLACED PWER SUPPLY \$1,224.5 Sep-17 REPLACED MEROOID SWITCH \$589.33 Sep-17 REPLACED MEROOID SWITCH \$589.33 Sep-17 REPLACED AUTO DIALER \$2,277.96 Apr-18 REPLACED AUTO DIALER \$2,277.96 Apr-18 DEWIRED LP2 SET UP BYPASS \$685.5 Apr-18 DEWIRED LP2 SET UP BYPASS \$685.5 May-18 RETURNED RENTAL BYPASS PUMP \$131.00 Jun-18 VACTORED LIFT STATION \$1,332.7 Sep-18 REPLACED GENERATOR \$37,500.00 Jan-19 REPLACED GENERATOR \$3,600.00 Jan-19 REPLACED HICODED EQUIPMENT \$8,600.00 Apr-19 REPLACED HICODED EQUIPMENT \$733.80			
Sep-17 REPLACED POWER SUPPLY \$1,224.58 Sep-17 REPLACED MERCOID SWITCH \$569.35 Sep-17 REPLACED MERCOID SWITCH \$579.59 Sep-17 REPLACED ATTO DIALER \$2277.99 Apr-18 REPLACED ATTO DIALER \$2277.99 Apr-18 REPLACED ATS DIALER \$309.50 Sep-18 REPLACED ATS \$100.50 Sep-18 REPLACED ATS \$100.50 Sep-18 REPLACED SWITCH SWIT			
Sep-17 REPLACED MEROOID SWITCH			
Sep-17 BYPASSED PUMP SET POINTS \$700.95 Dec-17 REPLACED AUTO DIALER \$2,277.95 Apr-18 REPLACED ATS \$5,081.65 Apr-18 DEWINED LP2 SET UP BYPASS \$565.55 May-18 RETURNED RENTAL BYPASS PUMP \$811.00 Dec-18 REPLACED ALCED GENERATOR \$737.60.00 Jan-19 REPLACED FLOODED EQUIPMENT \$8,500.00 Jan-19 REPLACED ALCED			
De-71 REPLACED AUTO DIALER \$2,277.98 Apr-18 REPLACED ATS \$5,091.85 Apr-18 DEWIRED LP 2 SET UP BYPASS \$665.58 Apr-18 DEWIRED LP 2 SET UP BYPASS \$665.58 Apr-18 REPLACED SET STATION \$1,932.74 Sap-18 REPLACED GENERATOR \$73,950.00 Jan-19 REPLACED GENERATOR \$8,500.00 Apr-19 REPLACED ATE CELL \$733.88			
Apr-18 REPLACED ATS \$5.081.63 Apr-18 DEWIRED LP2 SET UP BYPASS \$656.56 May-10 RETURNED RENTAL BYPASS PUMP \$11.00 Jun-18 VACTORED LIFE TSTATION \$1,392.74 Sep-18 REPLACED GENERATOR \$37,800.00 Jan-19 REPLACED GENERATOR \$8,500.00 Apr-19 REPLACED ATCOLD SET \$15.00 \$73.38.00 \$75.0			
Apr-18 DEWIRED LP2 SET UP BYPASS May-18 RETURNED RENTAL BYPASS PUMP S911.00 Jun-18 VACTORED LIFT STATION S1.932.74 Sep-18 REPLACED DENERATOR 33.750.00 Jan-19 REPLACED ACTOR ELOUDED EQUIPMENT Apr-19 REPLACED AIR CELL \$733.88			
Migy-18 RETURNED RENTAL BYPASS PUMP \$811.00 Jun-18 VACTORED LIFT STATION \$1,932.74 Sep-18 REPLACED GENERATOR \$37,950.00 Jan-19 REPLACED FLOODED EQUIPMENT \$8,500.00 Apr-19 REPLACED AIR CELL \$733.86			
Jun-18 VACTORED LIFT STATION \$1,932.74 Sep-18 REPLACED GENERATOR \$37,950.00 Jan-19 REPLACED FLOODED EQUIPMENT \$8,500.00 Apr-19 REPLACED AIR CELL \$733.86			
Sep-18 REPLACED GENERATOR			
Jan-19 REPLACED FLOODED EQUIPMENT \$8,500.00 Apr-19 REPLACED AIR CELL \$733.86			
Apr-19 REPLACED AIR CELL \$733.86			\$8,500.00
May-19 CLEANED LIFT STATION \$1,428.43	Apr-19	REPLACED AIR CELL	\$733.86
	May-19	CLEANED LIFT STATION	\$1,428.43
TOTAL \$72.637.53		TOTAL	\$72,637.53

### ADMIRES DOT		WATER LINE REPAIRS		Dec-16 7501 FM 1960 EAST - C	\$23,597.73
March Marc	REPAIR		COST	Feb-17 20006 LUCIA - I	\$2,046.02 \$2,705.39
April	Jan-15 8	627 PINES PLACE - C		Feb-17 8102 TWELFTH FAIRWAY - C	\$735.54
Res 5: 2000 ALESPOT SICKES 1.46.27	Jan-15 A Feb-15 V	TASCOCITA TRACE;ATASCOCITA RD	\$1,863.59 \$1,736.47	Mar-17 20010 FAWN HOLLOW - C Mar-17 8739 PINES PLACE - C	\$2,341.45 \$6,007.08
May 17 8981 PRIESTANCE 12-50. 12-	Feb-15 2 Mar-15 8	0350 ALLEGRO SHORES - I 338 ATASCOCITA LAKE WAY - C	\$1,148.67 \$2,408.44	Apr-17 19926 EIGHTEENTH FAIRWAY - I Apr-17 19510 SUNCOVE -C	\$2,120.55 \$2,603.08
36.4 Sept.	Mar-15 8	406 ATASCOCITA LAKE WAY - C	\$2,491.30	May-17 8619 PINES PLACE - C May-17 20335 ACAPUI CO COVE - I	\$2,353.85 \$2,286.13
June 19 200 ALCOLOGIA DE CREATE DE CONTROL D	Jun-15 P	INE ECHO:PINE SHORES - C	\$4,643,85	May-17 8323 LAUREL LEAF - C May-17 7815 MAGNOLIA COVE CT	\$3,258.79 \$2,803.37
3-01-5 BOS MAGNELAN GLEN 1 3-	Jun-15 7	803 LAKE MIST - C	\$57,350.34	Jun-17 8750 FM 1960 E	\$913.13 \$768.65
3.45 OF THE ESCAPPINE ESCAPPINE CONTROL OF THE TOTAL CONTROL OF THE TOTA	Jun-15 8 Jun-15 2	203 MAGNOLIA GLEN - I 0315 ARROW COVE - C	\$2,861.71	Jun-17 20411 SPOONWOOD DR	\$2,153.64 \$3,545.23
3.46 OLAMO AND OPPEN TO YALVES 2.50 SEPT TO SECRET OF THE SET OF	Jul-15 2	0339 ATASCOCITA SHORES - C	\$6,434.08	Jun-17 7411 FM 1960 E Jul-17 20323 SUNNY SHORES - I	\$1,692.04 \$1,118.25
Aug 15 000 HINST FOREST C 10 001 2000 HINST FOREST C 10 10 0	Jul-15 1	9611 PINE CLUSTER - C	\$1,263.90	Jul-17 REPAIRED 7 COMMERCIAL METERS Jul-17 REPAIRED 5 COMMERCIAL METERS	\$2,794.00 \$577.50
0.519 2000 SAMP OF CHESTS C 0.515 700 MINET FOREST - C 0.515 700 MINET FORE	Aug-15 8	003 HURST FOREST - C	\$993.98	Jul-17 INSTALLED INTERCONNECT VALVE	\$17,811.55 \$11,438.22
0.61 = 100 MeST FOREST C	Aug-15 1 Oct-15 2	9711 HURSTWOOD - C 0510 SUNNY SHORES - C	\$3,199.05	Aug-17 8018 PINE CUP DR	\$999.10 \$955.98
Aug-5 ets Sporte GEOVY - C. 19	Oct-15 8	334 BUNKER BEND - C	\$7,911.10	Aug-17 20310 Arrow Cove Dr Sep-17 8323 REBAWOOD - C	\$10,216.71
0.45 BITS PRINCE FORCE C 0.45 BITS PRINCE FORCE C 1.5 BITS SAME P 1.5 B	Aug-15 8	315 SHORE GROVE - C	\$514.21	Sep-17 7807 CHERRY PLACE CT - C	\$2,266.92 \$9,872.10
Sept 3 2010 GPACHNYCOLD - C 15 170 GPACHNYCOL	Oct-15 2	723 PINES PLACE - C	\$3.747.85	Oct-17 8923 PINES PLACE - C Oct-17 8030 TWELETH FAIRWAY - C	\$2,539.85 \$3,143.95
0.45 577 ON JUST FOREST C 0.45 5897 AUTHOR CERES C 0.45 5897 AUTHOR CER	Sep-15 2	0310 SPOONWOOD - C	\$11,368.97 \$1 182 14	Oct-17 20422 WOODSONG - C	\$1,668.37 \$7,316.28
0.419 1990 AUTHAN CEREN C	Oct-15 7	710 HURST FOREST - C	\$4,325.73	Oct-17 20510 PERRYOAK - C	\$1,507.52 \$9.362.10
0-45-1 (1902 AUTUMN CREEK - C. C. S. 227,55) 0-15-2 (1906 HERSTFOOL) C. C. S. 201,612 C. D. DE-17 ATASAC OKAS-HOMBART STATE C. S. 201,612 C. D. DE-17 ATASAC OKAS-HOMBART STATE C. S. 201,612 C. D. DE-17 ATASAC OKAS-HOMBART STATE C. S. 201,612 C. D. DE-17 ATASAC OKAS-HOMBART STATE C. S. 201,612 C. D. DE-17 ATASAC OKAS-HOMBART STATE C. S. 201,612 C. D. DE-17 ATASAC OKAS-HOMBART STATE C. S. 201,612 C. D. DE-17 ATASAC OKAS-HOMBART STATE C. S. 201,612 C. D. DE-17 ATASAC OKAS-HOMBART STATE C. S. 201,612 C. D. DE-17 ATASAC OKAS-HOMBART STATE C. S. 201,612 C. D. DE-17 ATASAC OKAS-HOMBART STATE C. S. 201,612 C. D. DE-17 ATASAC OKAS-HOMBART STATE C. S. 201,612 C. D. DE-17 ATASAC OKAS-HOMBART STATE C. D. DE-17 ATASAC O	Oct-15 1 Oct-15 8	9607 AUTUMN CREEK - C 331 LAUREL LEAF - C	\$2,661.06	Oct-17 8610 TIMBER VIEW - C Oct-17 8410 BUNKER BEND - C	\$2,079.00 \$2,578.62
0.4-15 1999 MURPET WOOD - C 0.4-15 2013 MARCH COVE : C 0.4-15 2013 MARCH CO	Oct-15 6	300 FM 1960	\$5,442.06	Dec-17 KINGS PARKWAY - HYDRANT -	\$8,210.09 \$2,139.33
0-0-16 800 SHIGHT PRINKY - C 0-16 10 10 10 10 10 10 10 10 10 10 10 10 10	Oct-15 1	9606 HURSTWOOD - C	\$2,863.62	Dec-17 ATASCA OAKS/KINGS PARKWAY - HYDRANTS	\$748.31 \$3,731.55
0-15 8027 VICELTH FARRWAY - C 81 286 82 83 256 83 83 256	Oct-15 8	930 SHOREVIEW - C	\$1,034.92	Dec-17 20419 ATASCOCITA SHORES	\$4,573.32 \$2,359.29
De-19 20176 SWEET FOREST : C 3 1918-39 White 1985 CARREST CARR	Oct-15 8 Oct-15 8	218 AMBER COVE - C 022 TWELFTH FAIRWAY - C	\$12,269.95	Jan-18 8010 REBAWOOD - C Jan-18 ATASCA OAKS HYDRANT	\$3,666.96 \$605.33
No-15 20006 ECREND CAL C	Nov-15 2	0407 SUNNY SHORES - C	\$2,556.33	Jan-18 20015 LEGEND OAKS - C Jan-18 8726 TIMBER VIEW - C	\$3,448.57 \$2,375.25
Du-15 2011 PERRYCAN - 1 10 - 10 - 10 - 10 - 10 - 10 - 10 -	Nov-15 1 Nov-15 2	9515 GAMBLE OAK - C 0006 LEGEND OAK - C	\$4,049.35	Feb-18 8603 SUMMIT PINES - C	\$3,106.23 \$2,019.63
Jun 19 2019 AMERICOVE - I SUN AMERICOVE - I SUN AMERICOVE - SU	Dec-15 2	0411 PERRYOAK - I	\$1,902.17	Mar-18 8731 PINES PLACE - C	\$4,431.94 \$3,431.57 \$8.804.99
Du-19 201 AT-SCOCTTA PROBES - C 3	Jan-16 8	218 AMBER COVE - I	\$1,903.00	Apr-18 20503 ATASCOCITA SHORES - C	\$6,436.23
Jun-19 1911 SWEETGUM FOREST - C 2.225.80 Jun-19 2012 DIP THEW LEVER TERD - 1 Field 2020 THE REPURS FERD - C 5.004.17 Field 2020 THE REPURS FERD - C 5.004.17 May-18 71.47 May-18	Dec-15 2	0115 ATASCOCITA SHORES - I 007 SEVENTEENTH GREEN - C	\$4,903.00 \$2,936.31	Apr-18 8331 LAUREL LEAF - C Apr-18 19918 EIGHTEENTH FAIRWAY - C	\$2,935.94 \$1,522.39 \$1,130.34
Ag-91-8 2001 FMENURST EBRO - 1 FE-91-8 2001 AND COLUMN GLEN - C S1 1983 77 FA-91-8 2001 AND COLUMN GLEN - C S1 1983 77 FA-91-8 2003 HURST FOREST - C S1 244 62 May-18 2002 FMENSIBLE FRES - 1 S1 240 May-18 2003 FMENSIBLE FRE	Jan-16 1	9511 SWEETGUM FOREST - C	\$2,225.98	Apr-18 20419 SPOONWOOD - C	\$3,145.69 \$4,227.35
No-15 20010 EIGHT EIGHT FARWAY - 1 No-15 20010 EIGHT EIGHT FARWAY - 1 S 3,200.48 Do-15 800 PM 1900 EAST - C S 3,046.20 Do-15 800 PM 1900 EAST - C S 3,046.20 Jun-18 20230 ARSOCOTA SHORES - 1 S 15 446.20 Jun-18 20230 ARSOCOTA SHORES - 1 S 15 446.20 Jun-18 20230 ARSOCOTA SHORES - 1 S 15 446.20 Jun-18 20230 ARSOCOTA SHORES - 1 S 15 446.20 Jun-18 20230 ARSOCOTA SHORES - 1 S 15 446.20 Jun-18 20230 ARSOCOTA SHORES - 1 S 15 446.20 Jun-18 20230 ARSOCOTA SHORES - 1 Ju	Aug.15 2	0015 PINEHLIRST BEND . I	\$556.01	May-18 8014 PINE CUP - C May-18 19520 PINEHURST TRAIL - C	\$3,541.21 \$6,334.31
No-15 20010 EIGHT EIGHT FARWAY - 1 No-15 20010 EIGHT EIGHT FARWAY - 1 S 3,200.48 Do-15 800 PM 1900 EAST - C S 3,046.20 Do-15 800 PM 1900 EAST - C S 3,046.20 Jun-18 20230 ARSOCOTA SHORES - 1 S 15 446.20 Jun-18 20230 ARSOCOTA SHORES - 1 S 15 446.20 Jun-18 20230 ARSOCOTA SHORES - 1 S 15 446.20 Jun-18 20230 ARSOCOTA SHORES - 1 S 15 446.20 Jun-18 20230 ARSOCOTA SHORES - 1 S 15 446.20 Jun-18 20230 ARSOCOTA SHORES - 1 S 15 446.20 Jun-18 20230 ARSOCOTA SHORES - 1 Ju	Feb-16 2 Feb-16 8	0510 RIVERSIDE PINES - C 003 HURST FOREST - C	\$4,834.19	May-18 ATASCA OAKS;FM 1960-C May-18 20502 RIVERSIDE PINES - I	\$3,150.28 \$1,923.14
De-01-58 000 PM 1990 EAST - C	Jan-16 8	014 PINE CUP - I	\$2,097.78	Jun-18 8211 LAKE SHORE VILLA - I	\$1,868.61
April 8022 SHORESHOULE - C April 8022 SHORESHOULE - C SUPPRISON OF THE STATE OF THE STORES - C SUPPRISON OF THE STATE OF THE STORES - C SUPPRISON OF THE STATE OF THE STORES - C SUPPRISON OF THE STATE OF THE STORES - C SUPPRISON OF THE STATE OF THE STORES - C SUPPRISON OF THE STATE OF THE STORES - C SUPPRISON OF THE STATE OF THE STORES - C SUPPRISON OF THE STATE OF THE STORES - C SUPPRISON OF THE STATE OF THE STORES - C SUPPRISON OF THE STATE OF THE STATE OF THE STORES - C SUPPRISON OF THE STATE OF THE STORES - C SUPPRISON OF THE STATE OF THE STA	Dec-15 8	300 FM 1960 EAST - C	\$2,444.82	Jun-18 20263 ATASCOCITA SHORES - I	\$1,517.70
May-18 2022 SHORESON E-1 May-18 7326 AGAS FV - C May-1	Apr-16 8	202 SHOREGROVE - C	\$1,601.23	Jun-18 8734 PINES PLACE - C	\$2,538.19
May-16 2003 PHESISTA PLACE - C	May-16 8	322 SHOREGROVE - I	\$716.40	Aug-18 20019 SWEETGUM FOREST - I	\$3,458.34 \$7,779.47
May-18 2022 AFASCOCITA PINES - C 35.0525 Jul-18 19822 AUTHAN CREEK - C 35.0525 Jul-18 19823 AUTHAN CREEK - C 35.0525 Jul-18 19823 AUTHAN CREEK - C 35.0525 Jul-18 19823 AUTHAN CREEK - C 35.0525 Jul-18 19807 AUTHAN CREEK - C	May-16 2 Mar-16 2	0323 ATASCOCITA SHORES - C 0003 PINEHURST PLACE - C	\$3,146.90 \$8,421.19	Aug-18 8731 PINES PLACE - C Aug-18 20228 SUNNY SHORES - C	\$2,620.43 \$4,672.74
Jul-19 19022 AUTUNN CREEK - C	May-16 2 Jun-16 8	1222 ATASCOCITA PINES - C 202 ARROW COVE - C	\$1,603.25 \$5,925.15	Aug-18 20607 ATASCOCITA SHORES - C Aug-18 7806 PINE GREEN - C	\$1,502.12 \$2,125.90
Jul-16 1991 NEHOC - 1	Jul-16 1	9623 AUTUMN CREEK - C	\$7,138.91	Aug-18 8306 BUNKER BEND - C	\$12,704.48 \$2,266.60
Jul-16 19807 AUTUNN OREEK - C	Jul-16 1	9511 NEHOC - I	\$1,042.55	Sep-18 20327 ACAPULCO COVE - C	\$4.867.77
Sephile SRYS BRIDGE STATE - C Och-16 19919 AUTUMN CREEK - 1 Och-16 19919 AUTUMN CREEK - 1 Och-16 2010 AUTUMN CREEK - 1 S1,197.50 Och-16 2010 AUTUMN CREEK - 1 S1,197.50 Och-16 2010 AUTUMN CREEK - 1 S1,197.50 Och-16 2010 AUTUMN CREEK - 1 S2,416.66 Doch-16 2010 AUTUMN CREEK - C Och-16 2010 AUTUMN CREEK - C S2,462.10 Nov-16 2010 THAN OCK AUTUMN CREEK - C S2,748.21 Mar-19 19915 STOROCUTA LAKE - 1 S2,004.10 Mar-19 19915 STOROCUTA LAKE WAY - C S2,004.10 Autumn CREEK - C S2,748.21 Mar-19 19915 AUTUMN CREEK - C S2,748.21 Mar-19 200 AUTUMN CREEK - C S2,748.21 Mar-19 19915 AUTUMN CREE	May-16 7	R15 LAKE MIST COURT - I	\$6,193.83	Sep-18 8615 SUMMIT PINES - C	\$4,297.22 \$756.73
Sephile SRYS BRIDGE STATE - C Och-16 19919 AUTUMN CREEK - 1 Och-16 19919 AUTUMN CREEK - 1 Och-16 2010 AUTUMN CREEK - 1 S1,197.50 Och-16 2010 AUTUMN CREEK - 1 S1,197.50 Och-16 2010 AUTUMN CREEK - 1 S1,197.50 Och-16 2010 AUTUMN CREEK - 1 S2,416.66 Doch-16 2010 AUTUMN CREEK - C Och-16 2010 AUTUMN CREEK - C S2,462.10 Nov-16 2010 THAN OCK AUTUMN CREEK - C S2,748.21 Mar-19 19915 STOROCUTA LAKE - 1 S2,004.10 Mar-19 19915 STOROCUTA LAKE WAY - C S2,004.10 Autumn CREEK - C S2,748.21 Mar-19 19915 AUTUMN CREEK - C S2,748.21 Mar-19 200 AUTUMN CREEK - C S2,748.21 Mar-19 19915 AUTUMN CREE	Aug-16 2	0347 ACAPULCO COVE - C	\$3,782.50	Oct-18 20330 ATASCOCITA SHORES - I	\$5,149.74
Sep-16 8523 PINES PLACE - C 10-16 191919 AUTUMN CREEK - 1 3 10 15 41 3 10 15	Sep-16 8 Sep-16 8	906 SHOREVIEW - I 319 SHOREVIEW - I	\$2,270.74	Sen-18 8203 AMBER COVE - C	\$3,281.84 \$1,426.55
0c-16 922 PARDEGROVE - 1	Oct-16 1	9619 AUTUMN CREEK - I	\$1,015.41	Jan-19 20526 PERRYOAK - C	\$3,133.26 \$4,308.30
Nov-16 8122 TWELTTH FAIRWAY - C Nov-16 98107 WINEHURIST FLACE - C 9899-47 Och-16 80107 WINEHURIST FLACE - C \$3,665.78 May-19 8810 PINES FLACE - C \$2,934.78 Nov-16 98105 WINEFURL FOREST - C \$3,655.78 May-19 8810 FINES FLACE - C \$2,934.78 Nov-16 98105 FM 1980 EAST - C \$3,515.75 Nov-16 8016 FM 1980 EAST - C \$3,515.75 Nov-16 8016 FM 1980 EAST - C \$3,655.77 Nov-16 8017 FM 1980 EAST - C \$3,655.77 Nov-16 8018 FM 1980 EAST - C \$3,655.77 Nov-16 8017 FM	Oct-16 2	0103 MAGNOLIA BEND - C	\$3,567.03	Jan-19 20515 RIVERSIDE PINES - C	\$4,679.65 \$2,197.77
Co-ti 6 6725 ATASCOCITA ROAD - C S3,655.78 Mar-19 8010 PINES PLACE - C S2,934.70 Nov-16 19916 SWEETGUM FOREST - C S2,748.21 Mar-19 19916 SWEETGUM FOREST - C S2,748.21 Mar-19 19916 ATASCO CARCA CARCA C Mar-19 19916 ATASCO C M	Nov-16 8	122 TWELFTH FAIRWAY - C	\$2,382.16	Feb-19 8523 ATSCOCITA LAKE - I	\$2,681,76
Nov-16 19918 SWEETGUM FOREST - C \$2,748.21 Mar-19 19915 ATASCA CAKS - C \$77. Nov-16 20015 MAGNOLIA BEID - I \$1,653.26 Nov-16 20015 MAGNOLIA GLEN - C \$3,399. Nov-16 20015 MAGNOLIA GLEN - C \$3,399. Mar-19 8047 MAGNOLIA GLEN - C \$2,748.99 Mar-19 8047 MAGNOLIA GLEN - C \$2,748.99 Mar-19 8047 MAGNOLIA GLEN - C \$4,653.77 Mar-19 8048 ATASCOCTTA ALKE WAY - C \$4,853.77 Mar-19 8048 ATASCOCTTA ALKE WAY - C \$4,853.77 Mar-19 8048 ATASCOCTTA ALKE WAY - C \$4,853. Mar-19 8048 ATASCOCTTA ALKE WAY - C \$3,341. Mar-19 8048 ATASCOCTTA ALKE WAY - C \$3,341. Mar-19 8048 ATASCOCTTA ROAD - I \$4,000. Mar-19 8048 ATASCOCTTA ROAD - I \$4,000. Mar-19 8048 ATASCOCTTA ROAD - I \$4,000. Mar-19 8049 ATAS	Oct-16 6	725 ATASCOCITA ROAD - C	\$3,655.78	Mar-19 8510 PINES PLACE - C	\$2,932.66
Nov-16 6828 FM 1980 EAST - C Nov-16 8113 PM 1980 ERSEN - C Dec-16 2031 ACQUILLO COVE - C Dec-16 2031 ACQUILLO COVE - C S 4,720.61 Dec-16 2031 ACQUILLO COVE - C Dec-16 2031 ACQUILLO COVE - C S 4,720.61 Dec-16 2031 ACQUILLO COVE - C S 4,720.75 May-19 8303 ACQUILLO COVE - C Jun-18 8019 SEVENTEENTH GREEN - C Jun-18 8019 SEVENTEENTH GREEN - C Jun-19 8019 ATASCOCITA RABNAY - I Jun-19 7211 ATASCOCITA RADA - I Jun-19 8010 LARREL LEAF - I Ju	Nov-16 1	9918 SWEETGUM FOREST - C	\$2,748.21	Mar-19 18915 ATASCA OAKS - C	\$767.27
Dec-16 7910 SEVENTEENTH GREEN - C Dec-16 20313 ACAPULCO COVE - C Dec-16 20313 BUNNES BEND - C Dec-16 20323 ATSOCOITA LAKE - C Dec-16 20323 BUNNES BEND - C	Nov-16 6	626 FM 1960 EAST - C	\$3,515.75	Mar-19 8247 MAGNOLIA GLEN - I	\$1,271.55 \$5,779.41
Jan-17 7814 PINEHURST TRAIL - C \$2,468.99 May-19 DISTRICT AREA - METER TESTING Jun-18 8018 SEVENTEENTH GREEN - C Jun-18 603 ATASCOCITA ROAD - I Jun-18 725 FM 1860	Dec-16 2	0331 ACAPULCO COVE - C		May-19 8303 ACAPULCO COVE - I	\$4,448.37 \$2,789.52
Jun-19 8019 SEVENTEENTH GREEN - C Jun-19 2000 FIGHTEENTH FAIRWAY - I Jun-19 7211 ATASCOCITA ROAD - I Jun-19 8397 LAUREL LEAF - I Jun-19 819 PINE SHORES - C Jun-19 KINOS PARKWAY FV - C 22.64h Aug-19 8300 FM 1980 - C 32.12. Aug-19 8300 FM 1980 - C 33.21. Aug-19 8300 FM 1980 - C 34.29. Aug-19 8301 FM 1980 - C 35.17.3. Co-19 19 8030 FM 1980 - C 35.17.3. Co-19 19 8030 FM 1980 - C 35.17.3. Co-19 19 2000 FM 1980 - C 36.19 1980 FM 1980 - C 3	Jan-17 7	514 PINEHURST TRAIL - C	\$2,468.99	May-19 DISTRICT AREA - METER TESTING	\$4,363.14 \$12,111.00
Jun-19 623 ATASCOCITA ROAD -1 Jun-19 6307 LAUREL (LEAF -1 Aug-19 6307 LAUREL (LEAF -1 Aug-19 6307 LAUREL (LEAF -1 Aug-19 6300 FM 1960 - C Aug-19 8300 FM 1960 - C Aug-19 8300 FM 1960 - C Aug-19 8300 FM 1960 - C Aug-19 8314 FINES PLACE - C SA 208. Aug-19 6300 FM 1960 - C Aug-19 6300 FM 1	Jan-17 8	406 ATASCOCITA LAKE WAY - C	\$2,094.11	Jun-19 8019 SEVENTEENTH GREEN - C	\$3,314.00 \$8,023.69
Jun-19 8307 LAUREL LEAF - 1 Jul-19 7825 EM 1980 - 1 Jul-19 7825 EM 1980 - 1 Jul-19 18419 PINE SHORES - C S. 6.04 Jul-19 18419 PINE SHORE - C S. 6.04 Jul-19 18411 PINES PLACE - C S. 6.04 Jul-19 18411 PINES PLACE - C S. 6.04 Jul-19 18411 PINES PLACE - C S. 6.04 Jul-19 1840 PINES PLACE - C Jul-19 1840 PINES PLAC				Jun-19 7211 ATASCOCITA ROAD - I	\$676.47
Jul-19 B419 PINE SHORES - C \$5,084 Jul-19 KINDS PARKWAY FV - C \$2,641 Aug-18 8002 FM 1980 - C \$3,212 Aug-18 8002 FM 1980 - C \$3,212 Aug-18 8002 FM 1980 - C \$3,212 Aug-18 9742 TIMES FW - C \$1,084 Aug-18 2011 FIGHTENTH FAIRWAY - I \$3,984 Aug-18 2011 FIGHTENTH FAIRWAY - I \$3,984 Aug-18 2011 FIGHTENTH FAIRWAY - I \$3,984 Aug-18 2011 FIGHTENTH FAIRWAY - I \$4,084 Aug-18 2011 FIGHTENTH FAIRWAY - I \$4,084 Aug-18 2011 FIGHTENTH FAIRWAY - C \$4,084 Aug-18 2014 WOODSONG - C \$4,084 Aug-18 2014 WOODSONG - C \$4,084 Aug-18 2014 FIGHTENTH FAIRWAY - C \$4,082 Aug-18 2014 FIGHTENTH FA				Jun-19 8307 LAUREL LEAF - I	\$2,899.79 \$2,832.29
Aug-19 8300 FM 1980 - C Aug-19 8742 TIMBER VIEW - C S10,641. Aug-19 8614 PINES PLACE - C Aug-19 8014 PINES PLACE - C Aug-19 8014 PINES PLACE - C Aug-19 8010 FM 1980 - 1 S3,996 S96				Jul-19 8419 PINE SHORES - C Jul-19 KINGS PARKWAY FV - C	\$5,084.61 \$2,641.50
Aug-19 8014 PINES PLACE - C \$4,28. Aug-19 2011 EIGHTEENTH FAIRWAY - I \$1,941. Aug-19 8300 FM 1890 - I \$3,946. Sug-19 8000 FM 1890 - I \$3,956. Sug-19 8000 FM 1890 - I \$3,956. Sug-19 8000 FM 1890 - I \$3,170. Oct-19 20400 FM 1890 - I \$3,170. Oct-19 20400 FM 1890 - I \$3,170. Oct-19 20400 FM				Aug-19 8300 FM 1960 - C	\$3,212.52 \$1,322.76
Aug-19 8300 FM 1980 - I \$3,986. Sep-19 8000 PINES PLACE - C Sep-19 8000 PINES PLACE -				Aug-19 8514 PINES PLACE - C	\$10,641.36 \$4,298.80 \$1,941.12
Och-19 19703 SWEETGUM FOREST - I \$1,468. Och-19 20403 WOODSONG - I \$1,072. Och-19 8026 TWEETH FARWAY - C \$1,616. Och-19 2020 ATASCOCTA SHORES - I \$1,165. Och-19 1900 ATASCOCTA SHORES - I \$1,165. Och-19 2023 ATASCOCTA LAKE - C \$1,947. Och-19 PINE CHOP - C \$2,808. Och-19 PINE ECHO - C \$2,808. Och-19 PINE SHACE - C \$2,7052. Nov-19 7011 FM 1980 - C \$8,828. De-19 2028 NY FOINT C \$3,808. De-19 2028 NY FOINT C \$3,808. De-19 2014 ATASCOCTA FOINT - C \$3,409. De-19 1914 ATASCOCTA FOINT - C \$3,409. Jan-20 2042 ATASCOCTA FOINT - C \$3,409. Jan-20 2042 ATASCOCTA FOINT - C \$3,609. Jan-20 2042 ATASCOCTA FOINT - C \$3,609. Jan-20 2042 ATASCOCTA SHOW OODSONG - C \$3,609. Jan-20 2070 PINES PILACE - C \$3,809. Jan-20 1900 PINES PILACE - C \$3				Aug-19 8300 FM 1960 - I	\$1,941.12 \$3,996.45 \$5,173.78
Oc+19 8026 TWEFLITH FAIRWAY - C Oc+19 18 000 AT ASSOCITA SHORES - 1 Oc+19 18 UNINY SHORES - C Oc+19 18 UNINY SHORES - C Oc+19 18 UNINY SHORES - C Oc+19 19 UNINE SHORES - C Oc+19 20 UNINE SHORES - C O				Oct-19 19703 SWEETGUM FOREST - I Oct-19 20403 WOODSONG - I	\$1,468.25 \$1,072.41
Och-19 SUNNY SHORES - C				Oct-19 8026 TWEFLTH FAIRWAY - C Oct-19 20700 ATASCOCITA SHORES - I	\$4,164.82 \$1,115.54
Oct-19 PINE ECHO- C \$28,883 Oct-19 PINES PLACE - C \$2,7052 Nov-19 7011 FM 1980 - C \$8,822 Doc-19 2020 W POW POW CC \$3,200 Doc-19 2014 NAGE SC \$3,200 Doc-19 19514 SANDY SHORES - C \$3,304 Doc-19 2014 ATASCOCTIA POINT - C \$4,932 Jan-20 8422 ATSCOCTIA LAKE WAY - C \$3,494 Jan-20 2014 W OODSON - C \$3,236 Jan-20 318 BUNKER BEND - C \$3,834 Jan-20 702 PINES HUNGES - C \$3,834 Jan-20 702 PINES HUNGS FWER - C \$3,844 Jan-20 702 PINES HUNGS FWER - C \$3,844 Jan-20 7072 PINES HUNGS FWER - C \$3,845 Jan-20 703 ST SEVENTEENTH GREEN - C \$3,844 May-20 2014 PERRYOAK - I \$1,200 Feb-20 8015 SEVENTEENTH GREEN - C \$3,200 Feb-20 8015 SEVENTEENTH GREEN - C \$3,200 Feb-20 19503 ATASCOCTIA SHORES - C \$3,207 May-20 8030 PINES FLACE - C \$3,207 May-20 8030 PINES FLACE - C \$3,207 May-20 19504 ATASCOCTIA SHORES - C \$1,131 Apr-20 19504 JUNGS FWER - C \$1,207 Apr-20 8050 PINES FLACE - C \$1,207 May-20 30507 FOREST STREAM - I \$1,533 Apr-20 19625 JUNGS FWOOD - I \$1,507 Apr-20 8050 PINES FLACE - I \$1,507 May-20 20507 FOREST STREAM - I \$1,533 Apr-20 19625 PINES FLACE - I \$1,507 May-20 20507 FOREST STREAM - I \$1,507				Oct-19 SUNNY SHORES - C Oct-19 20230 ATASCOCITA LAKE - C	\$2,476.59 \$1,947.71
Nov-19 7011 FM 1980 - C S8.828. Dec-19 2026 BIV POINT - C Dec-19 20123 SUNN YSHOES - C S4.088. Dec-19 20124 SUNN YSHOES - C S4.088. Dec-19 20144 ATASCOCTA FOINT - C JAP-20 8422 ATSCOCTIA LAKE WAY - C JAP-20 8422 ATSCOCTIA LAKE WAY - C JAP-20 8419 WOODSNOT - C JAP-20 8419 BUNKER BEND - C JAP-20 8419 BUNKER BEND - C JAP-20 8419 BUNKER BEND - C JAP-20 7803 KINGS RIVER - C JAP-20 80419 FERFANCH				Oct-19 PINE ECHO - C	\$3,702.60 \$2,893.00 \$27,052.51
Dec-19 20123 SUNN Y SHORES - C \$4,080. Dec-19 19014 SANDY SHORES - C \$4,381. Dec-19 20914 A TASCOCITA POINT - C \$4,932. Jan-20 20415 W JOCOSHOR - 1 \$2,375. Jan-20 20415 W JOCOSHOR - 1 \$2,375. Jan-20 20415 W JOCOSHOR - 1 \$2,375. Jan-20 7502 KINGS RIVER - C \$5,074. Jan-20 7503 KINGS RIVER - C \$3,475. Jan-20 7702 PINES PLACE - C \$3,475. Jan-20 7603 KINGS RIVER - C \$3,475. Jan-20 7702 PINEH PLIRST SHADOW - C \$3,475. Jan-20 7603 KINGS RIVER - C \$3,495. Jan-20 7603 KINGS RIVER - C \$3,495. Jan-20 8047 JAN-20 HELPHOR ST HALL - I \$1,407. JAN-20 1907 PINEH PLIRST TRAIL - I \$3,374. JAN-20 1907 PINEH PLIRST TRAIL - I \$3,466. JAN-20 3030 BAS FOLGES HORES - C \$3,287. JAN-20 1907 PINEH PLIRST TRAIL - I \$3,466. JAN-20 3030 BAS FOLGES HORES - C \$3,287. JAN-20 1907 PINES PLACE - I \$3,981. JAN-20 1907 PINES PLACE - I \$3,981. JAN-20 1907 PINES PLACE - I \$3,981. JAN-20 20 1907 PINES PLACE - I \$3,981. JAN-20 20 2008 PINES PLACE - I \$3,981. JAN-20 2008 PINES PLACE - I \$3,981. JAN				Nov-19 7011 FM 1960 - C	\$27,052.51 \$8,828.37 \$3,246.32
Dec-19 20914 ATASCOCITA POINT - C \$4,932. Jan-20 8423 ATSCOCITA LAKE WAY - C \$3.494. Jan-20 20415 WOODSOND - 1 \$2.375. Jan-20 21818 BUNKER BERD - C \$3.674. Jan-20 8727 PINES PLACE - C \$5.074. Jan-20 70 19627 PINES PL				Dec-19 20123 SUNN Y SHORES - C Dec-19 19514 SANDY SHORE - C	\$3,246.32 \$4,088.15 \$3,340.57
Jan-20 20415 WOODSONG - 1 \$2,375. Jan-20 318 BUNKER BEND - C \$3,854. Jan-20 8727 PINES PLACE - C \$6,074. Jan-20 7702 PINES PLACE - C \$6,074. Jan-20 7702 PINES PLACE - C \$3,247. Jan-20 7702 PINES PLACE - C \$8,879. Jan-20 2015 AT ASSOCITA SHORES - L \$3,240. Jan-20 8015 SEVENTEENTH GREEN - C \$8,899. Feb-20 19502 AT ASSOCITA SHORES - C \$3,249. Jan-20 803 PINES PLACE - C \$3,440.				Dec-19 20914 ATASCOCITA POINT - C Jan-20 8423 ATSCOCITA LAKE WAY - C	\$4,932.70 \$3,494.87
Jan-20 7503 KINGS RIVER - C \$3.475. Jan-20 7702 PINEHURS SHADOW - C \$5.211. Mar-20 8247 MAGNOLIA GLEN - I \$1,407. Feb-20 20514 PERRYOAK - I \$1,407. Feb-20 8015 SEVENTEENTH GREEN - C \$8.89. Feb-20 19805 A TASCOCITA SHORES - I \$3.287. Mar-20 19807 PINEHURST TRAIL - I \$3.387. Mar-20 19807 PINEHURST TRAIL - I \$3.387. Mar-20 19802 PINES HAGE-CIT SHORES - C \$1.81. Feb-20 20228 ATASCOCITS SHORES - C \$1.51. Ap-20 20208 ATASCOCITS SHORES - C \$1.51. Ap-20 19823 HURSTWOOD - I \$1.207. Ap-20 8022 PINES PILACE - I \$1.961. May-20 70 19824 HURSTWOOD - I \$1.207. May-20 2010 PERRYOAK - I \$1.961. May-20 2010 PERRYOAK - I \$1.707. May-20 2010 BATASCOCITA SHORES - C \$1.961. May-20 2010 BATASCOCITA SHORES - I \$1.707. May-20 2010 BATASCOCITA SHORES - C \$1.707.				Jan-20 8318 BUNKER BEND - C	\$2,375.39 \$3,834.88
Mar-20 8247 MAGNOLIA GLEN - i \$1,40.7. Feb-20 2016 PERRYOAK - 1 \$1,228. Feb-20 8015 SEVENTEENTH GREEN - C \$8,899. Feb-20 1950 A TASSOCIAT SHORES - I \$3,740. Mar-20 19907 PINEHURST TRAIL - I \$4,387. Mar-20 19907 PINEHURST TRAIL - I \$4,387. Mar-20 2020 A TASSOCIAT SHORES - C \$1,228. Feb-20 1950 A TASSOCIAT SHORES - C \$1,229. Feb-20 1950 A TASSOCIAT SHORES - C \$1,961. May-20 2011 A TASSOCIAT SHORES - C \$1,961. May-20 2011 B A TASSOCIAT SHORES - I \$1,961. May-20 2011 B A TASSOCIAT SHORES - I \$1,961. May-20 2011 B A TASSOCIAT SHORES - I \$2,152. May-20 2011 B A TASSOCIAT SHORES - I \$3,768. May-81 B TASOLE RUN - I \$1,752. May-81 B TASOLE RUN - I \$3,768. May-81 MAY SHORES - C \$3,083.				Jan-20 7503 KINGS RIVER - C	\$5,074.19 \$3,475.19 \$5,211.67
Feb-20 8015 SEVENTEENTH GREEN C \$8,890. Feb-20 1805 AT ASCOCITA SHORES - I \$3,740. Mar-20 18907 PINEHURST TRAIL - I \$4,387. Mar-20 18907 PINEHURST TRAIL - I \$4,387. Mar-20 18002 AT ASCOCITA SHORES - C \$3,289. Feb-20 2022 AT ASCOCITA SHORES - C \$3,299. Feb-20 2022 AT ASCOCITA SHORES - C \$3,299. AP-20 1802 AT ASCOCITA SHORES - C \$3,299. AP-20 1802 AT ASCOCITA SHORES - C \$3,269. AP-20 802 PINES PIACE - I \$1,961. May-20 70 802 PINES PIACE - I \$1,961. May-20 70 802 PINES PIACE - I \$1,961. May-20 2010 PERFYOAK - I \$1,279. May-20				Mar-20 8247 MAGNOLIA GLEN - i	\$5,211.67 \$1,407.81 \$1,228.68
Mar-20 19907 PINEHURST TRAIL - I \$4,387. Mar-20 2020 A TASCOCITA SHORES - C \$2,887. Mar-20 8030 PINES PLACE - C \$2,289. Feb-20 20226 A TASCOCITA SHORES - C \$1,131. Ap-20 20307 FOREST STREAM - I \$1,533. Ap-20 314 PINE GREEN - C \$3,486. Ap-20 802 PINES PLACE - I \$1,961. May-20 7811 TAMARKON COURT C \$8,874. May-20 20410 PERFYOM: I \$1,521. May-20 20410 PERFYOM: I \$3,173. May-20 8007 PINES PLACE - I \$3,768. May-20 8007 PINES PLACE - I \$3,768. May-20 8007 PINES PLACE - C \$1,788.				Feb-20 8015 SEVENTEENTH GREEN - C Feb-20 19503 ATASCOCITA SHORES - I	\$8,899.16 \$3,740.17
Mar-20 8003 PINES PLACE - C \$2.289. Feb-20 2025 ATASCOCITS SHORES - C \$1.131. Apr-20 2050 F PICHES T STREAM - 1 \$1.53. Apr-20 2050 F PICHES T STREAM - 1 \$1.53. Apr-20 814 PINE GREEN - C \$1.40. Apr-20 802 PINES PLACE - 1 \$1.91. May-20 7811 AMARRON COURT - C \$1.96. May-20 7811 AMARRON COURT - C \$3.874. May-20 18110 SWEET GUM FOREST - C \$3.375. May-20 2019 FINES PLACE - 1 \$3.91. May-20 802 PINES PLACE - 1 \$3.91. May-20 802 PINES PLACE - 1 \$3.91. May-20 802 PINES PLACE - 1 \$3.91. May-20 2019 ATASCOCITA SHORES - 1 \$3.768. May-18 1 NOBLE RUN - 1 \$3.768. May-20 2010 FINES PLACE - C \$1.708. May-20 8047 PINE SPLACE - C \$1.708.				Mar-20 19907 PINEHURST TRAIL - I Mar-20 20220 ATASCOCITA SHORES - C	\$4,387.88 \$2,887.00
Apr-20 20507 FOREST STREAM - 1 \$1,533. Apr-20 10502 FURSTWOOD - 1 \$1,207. Apr-20 10502 FURSTWOOD - 1 \$1,207. Apr-20 80502 FURS FLACE - 1 \$1,007. Apr-20 80502 FURS FLACE - 0 \$1,708. Apr-20 80502 FURS FLACE - 0 \$1,708. Apr-20 80508 FLACE -				Mar-20 8503 PINES PLACE - c Feb-20 20226 ATASCOCITS SHORES - C	\$3,289.96 \$1,131.41
Apr-20 8902 PINES PLACE - 1 \$1,961. May-20 7811 TAMARKON COURT C \$8,874. May-20 11 TAMARKON COURT C \$8,874. May-20 12 TAMARKON COURT C \$8,874. May-20 12 TAMARKON COURT C \$1,774. May-20 12 TAMARKON C \$1,774. May-20 12				Anr-20 19623 HURSTWOOD - I	\$1,533.44 \$1,207.69 \$3,466.05
May-20 20410 PERRYOAK - 1				Apr-20 8502 PINES PLACE - I	\$1,961,91
May-16 1 NOBLE RUN - 1 \$513. May-20 4079 PINE SHORES - C \$1,706. May-20 20080 SUNNY SHORES - C \$3,083.				May-20 20410 PERRYOAK - I	\$1.679.26
May-20 20080 SUNNY SHORES - C \$3,083.				May-20 8/U/ PINES PLACE - I May-20 20119 ATASCOCITA SHORES - I May-18 1 NOBLE RUN - I	\$2,152.24 \$3,768.72 \$513.87
TOTAL \$384,808.40 GRAND TOTAL \$1,445,519.				May-20 8407 PINE SHORES - C May-20 20080 SUNNY SHORES - C	\$1,706.43 \$3,083.68
	Т	OTAL	\$384,808.40	GRAND TOTAL	\$1,445,519.18

HARRIS COUNTY MUNICIPAL UTILITY DISTRICT NO. 132 HISTORICAL MAJOR MAINTENANCE SUMMARY Expenses \$2000 and Over Jun-20

	WATER PLANT #1	
REPAIR		
DATE	DESCRIPTION	COST
lup 15	REPLACED MERCOID SWITCH	\$975.87
	REPLACED MERCOID SWITCH	\$600.49
	INSTALLED WELL LOANER MOTOR	\$1,320.23
	REPAIRED WELL LOANER MOTOR	\$53,468.64
	REPLACED 12" CHECK VALVE	\$3,424.14
	CLEAN GST 1	\$15.892.56
	REPAIRED ATS	\$4.949.32
	CLEANED THE GST	\$4,770.49
	CLEANED GST AND HPT	\$6,234,49
	REPLACED BP CONTACTS & WP2	\$6,923.54
	REPLACED WELL MOTOR	\$42,445.70
	CLEANED GST 1, HPT 1 AND 3	\$3,054.39
Jun-18	CLEANED GST 2	\$5,101.70
Aug-18	REPLACED AIR COMPRESSOR BELT	\$2,257.20
Dec-18	REPLACED SOFT START	\$10,621.02
Jan-19	REPAIRED WELL MOTOR	\$29,801.20
Jan-19	REPAIRED WELL MOTOR	\$29,801.20
Jun-19	REPLACED BLEACH PUMP	\$2,400.00
Jul-19	INSTALLED BACKUP BLEACH PUMP	\$2,400.00
Aug-19	REPLACED SOIL FROM BLEACH LEAK	\$2,453.95
Oct-19	CALIBRATE PLC	\$2,878.74
May-20	REPAIR BP 4	\$17,385.50
May-20	REPAIR GENERATOR EXHAUST	\$3,755.30
	TOTAL	\$252,915.67

	WATER BLANT #6	
	WATER PLANT #2	
REPAIR		
DATE	DESCRIPTION	COST
	REPLACED BOOSTER PUMP 2 BREAKER	+-,
	REPLACED WELL MOTOR	\$32,302.60
	REPAIRED WELL METER	\$4,364.80
	REPAIRED BOOSTER PUMP MOTOR 1	\$4,199.53
	REPLACED GENERATOR TRANSFER SWITCH	T
Dec-16	REPAIRED BP MOTOR 3	\$5,696.21
	REINSTALLED BP MOTOR 1	\$3,631.57
	VACTORED AND CLEANED GST	\$3,995.07
	PUCHASED CONTROL TRANSFORMER	\$4,790.72
	REPLACED BOOSTER PUMP 3 STARTER	\$4,232.10
	REPLACED BP MOTOR 1	\$5,992.59
	REPAIR BP2	\$5,041.69
Nov-18	REPLACED 12" GATE VALVE	\$3,749.19
Feb-19	PURCHASED AIR RELEASE VALVE	\$2,490.40
Mar-19	GLEANED GST 2	\$4,950.00
Jun-19	REPLACED BLEACH PUMP	\$2,400.00
Jul-19	INSTALLED BACKUP BLEACH PUMP	\$2,400.00
Feb-20	REPAIR AIR RELEASE VALVE	\$3,462.13
Mar-20	INSTALL SURGE PROTECTION	\$2,964.07
Mar-20	REPLACED GST LEVEL GAUGE	\$3,365.61

	TOTAL	\$117,739.78

	LIFT STATION #1			
REPAIR				
DATE	DESCRIPTION	COST		
Apr-16 DERAC	GED LIFT PUMPS	\$2,080.85		
	ED LIFT STATION	\$28,429.56		
	ASE LIFT PUMPS	\$85,987.55		
	CED BREAKERS AND OVERLOADS	\$6,292.44		
	ED LIFT STATION AFTER HURRICANE	\$9,682.83		
Sep-17 REPLAC		\$2,133.56		
	ED LIFT STATION	\$5,459.65		
Oct-18 INSTALL	LED CONTROL PANEL EXHAUST FAN	\$2,303.94		
Nov-18 REPAIR	ED RAILS	\$2,661.12		
Nov-18 INSTALI	LED SOFT START	\$2,792.44		
Jan-19 REPAIR	ED LIFT PUMP 2	\$17,500.57		
Apr-19 REPAIR	ED LP 1	\$18,168.47		
May-19 CLEANE	ED GREASE FROM LIFT STATION	\$25,808.13		
Aug-19 REMOV	E RAGS FROM LP3	\$1,278.65		
Aug-19 CLEANE	ED GREASE FROM LIFT STATION	\$13,191.49		
Aug-19 REPLAC	CED LP3 CONTACTS	\$1,722.82		
Dec-19 REPAIR	ED LP2 CHECK VALVE	\$2,761.35		
Dec-19 ADDITIO	DNAL LS CLEANING	\$6,068.09		
Apr-20 PURCH	ASED/INSTALLED MIXERS	\$22,241.95		
TOTAL	-	\$234,323.51		

REPAIR	LIFT STATION #2	
DATE	DESCRIPTION	COST
Apr-18 REPL	ACED ATS	\$5,081.63
Jun-18 REPLACED LP3		\$12,164.02
Jun-18 CLEA	Jun-18 CLEANED LIFT STATION	
Sep-18 REPLACED GENERATOR		\$37,950.00
May-19 CLEA	\$2,020.88	
TOTAL \$57,441		

LIFT STATION #3						
REPAIR						
DATE	DESCRIPTION	COST				
Nov-15 REPA	IRED LP1	\$5,357.65				
Apr-18 REPL	ACED ATS	\$5,081.63				
Sep-18 REPL	ACED GENERATOR	\$37,950.00				
Jan-19 REPL	ACED FLOODED EQUIPMENT	\$8,500.00				
TOTA	L	\$56,889.28				

	WATER LINE REPAIRS	
REPAIR DATE	ADDRESS	соѕт
	8627 PINES PLACE - C	\$4,328.75
	21222 ATASCOCITA PLACE - I PINE ECHO;PINE SHORES - C	\$2,135.64 \$4,643.85
Jun-15	KINGS RIVER;ATASCOCITA SHORES - I	\$2,467.00
	7803 LAKE MIST - C	\$57,350.34
	20422 PERRYOAK - C 8203 MAGNOLIA GLEN - I	\$3,480.62 \$2,861.71
	20315 ARROW COVE - C	\$3,915.68
	PINE ECHO;PINE SHORES - I	\$3,967.68
	20339 ATASCOCITA SHORES - C CLEANED AND OPERATED VALVES	\$6,434.08 \$10,293.06
	8406 ATASCOCITA LAKE WAY - C	\$2,491.30
	7903 DEATON - C	\$2,727.43
	7710 HURST FOREST - C 20510 SUNNY SHORES - C	\$4,325.73 \$3,199.05
	20206 ATASCOCITA LAKE	\$1,366.75
	8334 BUNKER BEND - C	\$7,911.10
	20543 ATASCOCITA SHORES - C 8723 PINES PLACE - C	\$3,394.63 \$3,747.85
	20506 ATASCOCITA SHORES - C	\$3,661.83
	20310 SPOONWOOD - C	\$11,368.97
	8331 LAUREL LEAF - C 6300 FM 1960 EAST	\$3,068.52 \$5,442.06
	20319 ATASCOCITA SHORES	\$9,045.70
	8022 TWELFTH FAIRWAY - C	\$12,269.95
	20407 SUNNY SHORES - C 19523 AUTUMN CREEK - C	\$2,556.33 \$5,227.53
	19607 AUTUMN CREEK - C	\$5,227.53 \$2,661.06
Nov-15	20006 LEGEND OAK - C	\$4,049.35
	20339 ALLEGRO SHORES - C	\$4,935.76 \$6,256.40
	20014 EIGHTEENTH FAIRWAY - I 20115 ATASCOCITA SHORES - I	\$6,256.40 \$4,903.00
	8007 SEVENTEENTH GREEN - I	\$2,083.81
	8602 PINE SHORES - I	\$2,102.09
	20510 RIVERSIDE PINES - C 8003 HURST FOREST - C	\$6,046.17 \$4,834.19
	20010 EIGHTEENTH FAIRWAY - I	\$3,280.48
	19511 SWEETGUM FOREST - C	\$2,225.98
	8014 PINE CUP - I 8300 FM 1960 EAST - C	\$2,097.78 \$2,444.82
	8007 SEVENTEENTH GREEN - C	\$2,936.31
	19619 GAMBLE OAK - C	\$3,442.58
	20315A SUNNY SHORES - C ATASCA OAKS FV - C	\$3,048.30 \$2,986.82
	20323 ATASCOCITA SHORES - C	\$3,146.90
	20003 PINEHURST PLACE - C	\$8,421.19
	8202 ARROW COVE - C 7807 CHERRY PLACE CT - I	\$5,925.15 \$2,037.52
	7815 LAKE MIST COURT - I	\$6,193.83
	8015 SEVENTEENTH GREEN - C	\$2,039.37
	19623 AUTUMN CREEK - C 19507 AUTUMN CREEK - C	\$7,138.91 \$2,703.02
	20347 ACAPULCO COVE - C	\$3,782.50
	8523 PINES PLACE - C	\$3,078.73
	20103 MAGNOLIA BEND - C 6725 ATASCOCITA ROAD - C	\$3,567.03 \$3,655.78
Nov-16	8010 TWELFTH FAIRWAY - C	\$3,400.30
	8111 PINE GREEN - C	\$2,094.02
	19918 SWEETGUM FOREST - C 6626 FM 1960 EAST - C	\$2,748.21 \$3,515.75
	7910 SEVENTEENTH GREEN - C	\$4,720.61
	20331 ACAPULCO COVE - C	\$4,653.77
	20342 ALLEGRO SHORES - C 7501 FM 1960 EAST - C	\$4,723.76 \$23,597.73
	20006 LUCIA - I	\$2,046.02
Mar-17	8319 LAUREL LEAF - C	\$4,390.59
	20266 IVY POINT - C 20010 FAWN HOLLOW - C	\$2,705.39 \$2,341.45
	8739 PINES PLACE - C	\$6,007.08
	19510 SUNCOVE -C	\$2,603.08
	20335 ACAPULCO COVE - I 8323 LAUREL LEAF - C	\$2,286.13 \$3,258.79
	7815 Magnolia Cove Ct	\$2,803.37
Jun-17	8735 PINES PLACE DR - C	\$3,545.23
	20411 Spoonwood Dr REPAIRED 7 COMMERCIAL METERS	\$2,153.64 \$2,794.00
	MATERIALS FOR 16 VALVES	\$17,811.55
	INSTALLED INTERCONNECT VALVE	\$11,438.22
	19611 PINE ECHO DR INSTALLED 16-INCH VALVE 7351 FM 1960	\$3,661.53 \$8,627.16
	INSTALLED 16-INCH VALVE 7351 FM 1960 INSTALLED 16-INCH INSTA-VALVE 72151 FM 1960	\$37,291.88
Jun-17	INSTALLED 2' IRR SHORT TAP AND METER	\$3,000.00
	8323 REBAWOOD - C 8026 SEVENTEENTH GREEN - I	\$10,216.71 \$2,266.92
	7807 CHERRY PLACE CT - C	\$2,266.92 \$9,872.10
May-17	8619 PINES PLACE - C	\$2,353.85
	19611 PINE ECHO - C 8300 FM 1960 METER	\$7,316.28 \$9.362.10
	8300 FM 1960 METER 8610 TIMBER VIEW - C	\$9,362.10 \$2,079.00
Oct-17	8410 BUNKER BEND - C	\$2,578.62
	8030 TWELFTH FAIRWAY - C	\$3,143.95 \$8,240.00
	20430 PERRYOAK-C 8423 REBAWOOD - C	\$8,210.09 \$4,573.32
Oct-17	8723 PINES PLACE - C	\$2,539.85
	20419 ATASCOCITA SHORES	\$2,359.29
Ь	TOTAL	\$530,799.31

Jan-18 8010 REBAWOOD - C	ı
	\$3,666.96
Jan-18 20015 LEGEND OAKS - C	\$1,313.40
Feb-18 8118 PINE GREEN - C	\$3,106.23
Feb-18 8603 SUMMIT PINES - C	\$2,019.63
Jan-18 8726 TIMBER VIEW - C	\$2,375.25
Mar-18 8338 ATASCOCITA LAKE WAY - C	\$4,431.94
Apr-18 8214 SHOREGROVE - C	\$8,804.99
Apr-18 8019 REBAWOOD - C	\$2,935.94
Apr-18 20419 SPOONWOOD - C	\$3,145.69
Apr-18 7814 TWELFTH FAIRWAY - C	\$4,227.35
May-18 8014 PINE CUP - C	\$3,541.21
May-18 19520 PINEHURST TRAIL - C	\$6,334.31
May-18 ATASCA OAKS;FM 1960-C	\$3,150.28
Mar-18 8731 PINES PLACE - C	\$3,431.57
Jun-18 20007 PINEHURST BEND - I	\$2,164.48
Jun-18 8710 FM 1960	\$4,686.21
Apr-18 20503 ATASCOCITA SHORES - C	\$6,436.23
Aug-18 20019 SWEETGUM FOREST - I	\$3,458.34
Jul-18 8739 PINES PLACE - C	\$7,779.47
Aug-18 20228 SUNNY SHORES - C	\$4,672.74
Aug-18 7806 PINE GREEN - C	\$2,125.90
Aug-18 ATASCOCITA SHORES	\$12,704.48
Aug-18 8306 BUNKER BEND - C	\$2,266.60
Aug-18 20015 LEGEN OAKS - C	\$2,579.92
Sep-18 8222 AMBER COVE - C	\$4,297.22
Sep-18 20327 ACAPULCO COVE - C	\$4,867.77
Sep-18 8203 AMBER COVE - C	\$3,181.84
Oct-18 8519 REBAWOOD - C	\$4,589.81
Oct-18 20330 ATASCOCITA SHORES - I	\$5,149.74
Oct-18 20320 ATSCOCITA SHORES - C	\$5,654.12
Jan-19 8954 SHIREVIEW - C	\$3,133.26
Jan-19 20526 PERRYOAK - C	\$4,308.30
Jan-19 20014 EITHGEENTH FAIRWAY - C	\$4,679.65
Dec-18 18918 TOWN CENTER - C	\$8,337.57
Mar-19 19511 SHOREVIEW - I	\$2,347.55
Mar-19 7806 BEAVER LAKE - C	\$3,399.42
Jan-19 20515 RIVERSIDE PINES - C	\$2,197.77
Mar-19 8510 PINES PLACE - C	\$2,932.66
Apr-19 8343 ATASCOCITA LAKE WAY - I	\$5,779.41
Apr-19 KINGS PARKWAY;FM 1960	\$4,448.37
May-19 8303 ACAPULCO COVE - I	\$2,789.52
May-19 8346 ATASCOCITA LAKE WAY - C	\$4,363.14
May-19 DISTRICT AREA - METER TESTING	\$12,111.00
Jun-19 7711 PINE CUP -C	\$3,314.00
Jun-19 8019 SEVENTEENTH GREEN - C	\$8,023.69
Jun-19 20007 EIGHTEENTH FAIRWAY - I	\$2,741.94
Jun-19 8307 LAUREL LEAF - I	\$2,899.79
Jul-19 7525 FM 1960 - I	\$2,832.29
	\$5,084.61
Jul-19 8419 PINE SHORES - C	
Jul-19 8419 PINE SHORES - C Jul-19 KINGS PARKWAY FV - C	\$2,641.50
	\$2,641.50 \$10,641.36
Jul-19 KINGS PARKWAY FV - C	
Jul-19 KINGS PARKWAY FV - C Aug-19 8742 TIMBER VIEW - C	\$10,641.36
Jul-19 KINGS PARKWAY FV - C Aug-19 8742 TIMBER VIEW - C Sep-19 8603 PINES PLACE - C Aug-19 8514 PINES PLACE - C Oct-19 8026 TWEFLTH FAIRWAY - C	\$10,641.36 \$5,173.78
Jul-19 KINGS PARKWAY FV - C Aug-19 8742 TIMBER VIEW - C Sep-19 8603 PINES PLACE - C Aug-19 8514 PINES PLACE - C Oct-19 8026 TWEFLTH FAIRWAY - C Oct-19 SUNNY SHORES - C	\$10,641.36 \$5,173.78 \$4,298.80
Jul-19 KINGS PARKWAY FV - C Aug-19 8742 TIMBER VIEW - C Sep-19 8603 PINES PLACE - C Aug-19 8514 PINES PLACE - C Oct-19 8026 TWEFLTH FAIRWAY - C Oct-19 SUNNY SHORES - C Oct-19 PINE ECHO - C	\$10,641.36 \$5,173.78 \$4,298.80 \$4,164.82
Jul-19 KINGS PARKWAY FV - C Aug-19 8742 TIMBER VIEW - C Sep-19 8603 PINES PLACE - C Aug-19 8514 PINES PLACE - C Oct-19 8026 TWEFLTH FAIRWAY - C Oct-19 SUNNY SHORES - C Oct-19 PINE ECHO - C Oct-19 PINES PLACE - C	\$10,641.36 \$5,173.78 \$4,298.80 \$4,164.82 \$2,476.59 \$2,893.00 \$27,052.51
Jul-19 KINGS PARKWAY FV - C Aug-19 8742 TIMBER VIEW - C Sep-19 8603 PINES PLACE - C Aug-19 8614 PINES PLACE - C Oct-19 8026 TWEFLTH FAIRWAY - C Oct-19 SUNNY SHORES - C Oct-19 PINE ECHO - C Oct-19 PINES PLACE - C Nov-19 7011 FM 1960 - C	\$10,641.36 \$5,173.78 \$4,298.80 \$4,164.82 \$2,476.59 \$2,893.00 \$27,052.51 \$8,828.37
Jul-19 KINGS PARKWAY FV - C Aug-19 8742 TIMBER VIEW - C Sep-19 8603 PINES PLACE - C Aug-19 8514 PINES PLACE - C Oct-19 8026 TWEFLTH FAIRWAY - C Oct-19 SUNNY SHORES - C Oct-19 PINE ECHO - C Oct-19 PINES PLACE - C	\$10,641.36 \$5,173.78 \$4,298.80 \$4,164.82 \$2,476.59 \$2,893.00 \$27,052.51
Jul-19 KINGS PARKWAY FV - C Aug-19 8742 TIMBER VIEW - C Sep-19 8603 PINES PLACE - C Aug-19 8514 PINES PLACE - C Oct-19 8026 TWEFLTH FAIRWAY - C Oct-19 SUNNY SHORES - C Oct-19 PINE ECHO - C Oct-19 PINES PLACE - C Nov-19 7011 FM 1960 - C Dec-19 19514 SANDY SHORE - C Dec-19 20914 ATASCOCITA POINT - C	\$10,641.36 \$5,173.78 \$4,298.80 \$4,164.82 \$2,476.59 \$2,893.00 \$27,052.51 \$8,828.37 \$3,340.57 \$4,932.70
Jul-19 KINGS PARKWAY FV - C Aug-19 8742 TIMBER VIEW - C Sep-19 8603 PINES PLACE - C Aug-19 8514 PINES PLACE - C Oct-19 8026 TWEFLTH FAIRWAY - C Oct-19 SUNNY SHORES - C Oct-19 PINE ECHO - C Oct-19 PINES PLACE - C Nov-19 7011 FM 1960 - C Dec-19 19514 SANDY SHORE - C Dec-19 20914 ATASCOCITA POINT - C Dec-19 20123 SUNN Y SHORES - C	\$10,641.36 \$5,173.78 \$4,298.80 \$4,164.82 \$2,476.59 \$2,893.00 \$27,052.51 \$8,828.37 \$3,340.57 \$4,932.70 \$4,088.15
Jul-19 KINGS PARKWAY FV - C Aug-19 8742 TIMBER VIEW - C Sep-19 8603 PINES PLACE - C Aug-19 8614 PINES PLACE - C Oct-19 8026 TWEFLTH FAIRWAY - C Oct-19 SUNNY SHORES - C Oct-19 PINE ECHO - C Oct-19 PINES PLACE - C Nov-19 7011 FM 1960 - C Dec-19 19514 SANDY SHORE - C Dec-19 20914 ATASCOCITA POINT - C Dec-19 20123 SUNN Y SHORES - C Jan-20 8423 ATSCOCITA LAKE WAY - C	\$10,641.36 \$5,173.78 \$4,298.80 \$4,164.82 \$2,476.59 \$2,893.00 \$27,052.51 \$8,828.37 \$3,340.57 \$4,932.70 \$4,088.15 \$3,494.87
Jul-19 KINGS PARKWAY FV - C Aug-19 8742 TIMBER VIEW - C Sep-19 8603 PINES PLACE - C Aug-19 8514 PINES PLACE - C Oct-19 8026 TWEFLTH FAIRWAY - C Oct-19 SUNNY SHORES - C Oct-19 PINE ECHO - C Oct-19 PINES PLACE - C Nov-19 7011 FM 1960 - C Dec-19 19514 SANDY SHORE - C Dec-19 20914 ATASCOCITA POINT - C Dec-19 20123 SUNN Y SHORES - C Jan-20 8423 ATSCOCITA LAKE WAY - C Jan-20 20415 WOODSONG - I	\$10,641.36 \$5,173.78 \$4,298.80 \$4,164.82 \$2,476.59 \$2,893.00 \$27,052.51 \$8,828.37 \$3,340.57 \$4,932.70 \$4,088.15 \$3,494.87 \$2,375.39
Jul-19 KINGS PARKWAY FV - C Aug-19 8742 TIMBER VIEW - C Sep-19 8603 PINES PLACE - C Aug-19 8614 PINES PLACE - C Oct-19 8026 TWEFLTH FAIRWAY - C Oct-19 SUNNY SHORES - C Oct-19 PINE ECHO - C Oct-19 PINES PLACE - C Nov-19 7011 FM 1960 - C Dec-19 19514 SANDY SHORE - C Dec-19 20914 ATASCOCITA POINT - C Dec-19 20123 SUNN Y SHORES - C Jan-20 8423 ATSCOCITA LAKE WAY - C Jan-20 20415 WOODSONG - I Jan-20 8727 PINES PLACE - I	\$10,641.36 \$5,173.78 \$4,298.80 \$4,164.82 \$2,476.59 \$2,893.00 \$27,052.51 \$8,828.37 \$3,340.57 \$4,932.70 \$4,088.15 \$3,494.87 \$2,375.39 \$4,031.01
Jul-19 KINGS PARKWAY FV - C Aug-19 8742 TIMBER VIEW - C Sep-19 8603 PINES PLACE - C Aug-19 8514 PINES PLACE - C Oct-19 8026 TWEFLTH FAIRWAY - C Oct-19 SUNNY SHORES - C Oct-19 PINE ECHO - C Oct-19 PINE ECHO - C Oct-19 PINES PLACE - C Nov-19 7011 FM 1960 - C Dec-19 19514 SANDY SHORE - C Dec-19 20914 ATASCOCITA POINT - C Dec-19 20123 SUNN Y SHORES - C Jan-20 8423 ATSCOCITA LAKE WAY - C Jan-20 20415 WOODSONG - I Jan-20 8727 PINES PLACE - I Jan-20 7503 KINGS RIVER - C	\$10,641.36 \$5,173.78 \$4,298.80 \$4,164.82 \$2,476.59 \$2,893.00 \$27,052.51 \$8,828.37 \$3,340.57 \$4,932.70 \$4,088.15 \$3,494.87 \$2,375.39 \$4,031.01 \$3,475.19
Jul-19 KINGS PARKWAY FV - C Aug-19 8742 TIMBER VIEW - C Sep-19 8603 PINES PLACE - C Aug-19 8614 PINES PLACE - C Oct-19 8026 TWEFLTH FAIRWAY - C Oct-19 SUNNY SHORES - C Oct-19 PINES PLACE - C Oct-19 PINES PLACE - C Nov-19 7011 FM 1960 - C Dec-19 19514 SANDY SHORE - C Dec-19 20123 SUNN Y SHORES - C Jan-20 8423 ATSCOCITA POINT - C Jan-20 8727 PINES PLACE - I Jan-20 7503 KINGS RIVER - C Jan-20 7702 PINEHURST SHADOW - C	\$10,641.36 \$5,173.78 \$4,298.80 \$4,164.82 \$2,476.59 \$2,893.00 \$27,052.51 \$8,828.37 \$3,340.57 \$4,932.70 \$4,088.15 \$3,494.87 \$2,375.39 \$4,031.01 \$3,475.19 \$5,211.67
Jul-19 KINGS PARKWAY FV - C Aug-19 8742 TIMBER VIEW - C Sep-19 8603 PINES PLACE - C Aug-19 8514 PINES PLACE - C Oct-19 8026 TWEFLTH FAIRWAY - C Oct-19 SUNNY SHORES - C Oct-19 PINE ECHO - C Oct-19 PINES PLACE - C NOv-19 7011 FM 1960 - C Dec-19 19514 SANDY SHORE - C Dec-19 20914 ATASCOCITA POINT - C Dec-19 20123 SUNN Y SHORES - C Jan-20 8423 ATSCOCITA LAKE WAY - C Jan-20 20415 WOODSONG - I Jan-20 7503 KINGS RIVER - C Jan-20 7702 PINEHURST SHADOW - C Feb-20 8015 SEVENTEENTH GREEN - C	\$10,641.36 \$5,173.78 \$4,298.80 \$4,164.82 \$2,476.59 \$2,893.00 \$27,052.51 \$8,828.37 \$3,340.57 \$4,932.70 \$4,088.15 \$3,494.87 \$2,375.39 \$4,031.01 \$3,475.19 \$5,211.67 \$8,899.16
Jul-19 KINGS PARKWAY FV - C Aug-19 8742 TIMBER VIEW - C Sep-19 8603 PINES PLACE - C Aug-19 8514 PINES PLACE - C Oct-19 8026 TWEFLTH FAIRWAY - C Oct-19 SUNNY SHORES - C Oct-19 PINE ECHO - C Oct-19 PINES PLACE - C Nov-19 7011 FM 1960 - C Dec-19 19514 SANDY SHORE - C Dec-19 20914 ATASCOCITA POINT - C Dec-19 20123 SUNN Y SHORES - C Jan-20 8423 ATSCOCITA LAKE WAY - C Jan-20 20415 WOODDONG - I Jan-20 8727 PINES PLACE - I Jan-20 7702 PINEHURST SHADOW - C Feb-20 8015 SEVENTEENTH GREEN - C Feb-20 19503 ATASCOCITA SHORES - I	\$10,641.36 \$5,173.78 \$4,298.80 \$4,164.82 \$2,476.59 \$2,893.00 \$27,052.51 \$8,828.37 \$3,340.57 \$4,932.70 \$4,088.15 \$3,494.87 \$2,375.39 \$4,031.01 \$3,475.19 \$5,211.67 \$8,899.16 \$3,740.17
Jul-19 KINGS PARKWAY FV - C Aug-19 8742 TIMBER VIEW - C Sep-19 8603 PINES PLACE - C Aug-19 8514 PINES PLACE - C Oct-19 8026 TWEFLTH FAIRWAY - C Oct-19 SUNNY SHORES - C Oct-19 PINE ECHO - C Oct-19 PINES PLACE - C Nov-19 7011 FM 1960 - C Dec-19 19514 SANDY SHORE - C Dec-19 20914 ATASCOCITA POINT - C Dec-19 20123 SUNN Y SHORES - C Jan-20 8423 ATSCOCITA LAKE WAY - C Jan-20 20415 WOODSONG - I Jan-20 8727 PINES PLACE - I Jan-20 7702 PINEHURST SHADOW - C Feb-20 8015 SEVENTEENTH GREEN - C Feb-20 19503 ATASCOCITA SHORES - I Jan-20 8318 BUNKER BEND - C	\$10,641.36 \$5,173.78 \$4,298.80 \$4,164.82 \$2,476.59 \$2,893.00 \$27,052.51 \$8,828.37 \$3,340.57 \$4,038.15 \$3,494.87 \$2,375.39 \$4,031.01 \$3,475.19 \$5,211.67 \$8,899.16 \$3,740.17 \$3,834.88
Jul-19 KINGS PARKWAY FV - C Aug-19 8742 TIMBER VIEW - C Sep-19 8603 PINES PLACE - C Aug-19 8514 PINES PLACE - C OCt-19 8026 TWEFLTH FAIRWAY - C OCt-19 SUNNY SHORES - C OCt-19 PINE ECHO - C OCt-19 PINES PLACE - C NOv-19 7011 FM 1960 - C Dec-19 19514 SANDY SHORE - C Dec-19 20914 ATASCOCITA POINT - C Dec-19 20123 SUNNY SHORES - C Jan-20 8423 ATSCOCITA LAKE WAY - C Jan-20 20415 WOODSONG - I Jan-20 7702 PINES PLACE - I Jan-20 7702 PINEHURST SHADOW - C Feb-20 8015 SEVENTEENTH GREEN - C Feb-20 19503 ATASCOCITA SHORES - I Jan-20 8318 BUNKER BEND - C Dec-19 20266 IVY POINT - C	\$10,641.36 \$5,173.78 \$4,298.80 \$4,164.82 \$2,476.59 \$2,893.00 \$27,052.51 \$8,828.37 \$3,340.57 \$4,932.70 \$4,088.15 \$3,494.87 \$2,375.39 \$4,031.01 \$3,475.19 \$5,211.67 \$8,899.16 \$3,740.17 \$3,834.88
Jul-19 KINGS PARKWAY FV - C Aug-19 8742 TIMBER VIEW - C Sep-19 8603 PINES PLACE - C Aug-19 8514 PINES PLACE - C Oct-19 8026 TWEFLTH FAIRWAY - C Oct-19 SUNNY SHORES - C Oct-19 PINE ECHO - C Oct-19 PINES PLACE - C Nov-19 7011 FM 1960 - C Dec-19 19514 SANDY SHORE - C Dec-19 20914 ATASCOCITA POINT - C Dec-19 20914 ATASCOCITA POINT - C Dec-19 20123 SUNN Y SHORES - C Jan-20 8423 ATSCOCITA LAKE WAY - C Jan-20 20415 WOODSONG - I Jan-20 7503 KINGS RIVER - C Jan-20 7702 PINEHURST SHADOW - C Feb-20 8015 SEVENTEENTH GREEN - C Feb-20 19503 ATASCOCITA SHORES - I Jan-20 8318 BUNKER BEND - C Dec-19 20266 IVY POINT - C Jan-20 8727 PINES PLACE - C	\$10,641.36 \$5,173.78 \$4,298.80 \$4,164.82 \$2,476.59 \$2,893.00 \$27,052.51 \$8,828.37 \$3,340.57 \$4,932.70 \$4,088.15 \$3,494.87 \$2,375.39 \$4,031.01 \$3,475.19 \$5,211.67 \$8,899.16 \$3,740.17 \$3,834.88 \$3,246.32 \$5,074.19
Jul-19 KINGS PARKWAY FV - C Aug-19 8742 TIMBER VIEW - C Sep-19 8603 PINES PLACE - C Aug-19 8514 PINES PLACE - C Oct-19 8026 TWEFLTH FAIRWAY - C Oct-19 SUNNY SHORES - C Oct-19 PINE ECHO - C Oct-19 PINES PLACE - C Nov-19 7011 FM 1960 - C Dec-19 19514 SANDY SHORE - C Dec-19 19514 SANDY SHORE - C Dec-19 20914 ATASCOCITA POINT - C Dec-19 20123 SUNN Y SHORES - C Jan-20 8423 ATSCOCITA LAKE WAY - C Jan-20 8423 ATSCOCITA LAKE WAY - C Jan-20 20415 WOODSONG - I Jan-20 8727 PINES PLACE - I Jan-20 7702 PINEHURST SHADOW - C Feb-20 8015 SEVENTEENTH GREEN - C Feb-20 19503 ATASCOCITA SHORES - I Jan-20 8727 PINES PLACE - C Mar-20 20220 ATASCOCITA SHORES - C	\$10,641.36 \$5,173.78 \$4,298.80 \$4,164.82 \$2,476.59 \$2,893.00 \$27,052.51 \$8,828.37 \$3,340.57 \$4,932.70 \$4,088.15 \$3,494.87 \$2,375.39 \$4,031.01 \$3,475.19 \$5,211.67 \$8,899.16 \$3,740.17 \$3,834.88 \$3,246.32 \$5,074.19 \$2,887.00
Jul-19 KINGS PARKWAY FV - C Aug-19 8742 TIMBER VIEW - C Sep-19 8603 PINES PLACE - C Aug-19 8514 PINES PLACE - C Oct-19 8026 TWEFLTH FAIRWAY - C Oct-19 SUNNY SHORES - C Oct-19 PINE ECHO - C Oct-19 PINE ECHO - C Oct-19 PINES PLACE - C Nov-19 7011 FM 1960 - C Dec-19 19514 SANDY SHORE - C Dec-19 20914 ATASCOCITA POINT - C Dec-19 20123 SUNN Y SHORES - C Jan-20 8423 ATSCOCITA LAKE WAY - C Jan-20 20415 WOODSONG - I Jan-20 8727 PINES PLACE - I Jan-20 7702 PINEHURST SHADOW - C Feb-20 8015 SEVENTEENTH GREEN - C Feb-20 19503 ATASCOCITA SHORES - I Jan-20 8727 PINES PLACE - C Mar-20 20220 ATASCOCITA SHORES - C Mar-20 20220 ATASCOCITA SHORES - C Mar-20 8503 PINES PLACE - C	\$10,641.36 \$5,173.78 \$4,298.80 \$4,164.82 \$2,476.59 \$2,893.00 \$27,052.51 \$8,828.37 \$3,340.57 \$4,038.15 \$3,494.87 \$2,375.39 \$4,031.01 \$3,475.19 \$5,211.67 \$8,899.16 \$3,740.17 \$3,834.88 \$3,246.32 \$5,074.19 \$2,887.00 \$3,289.96
Jul-19 KINGS PARKWAY FV - C Aug-19 8742 TIMBER VIEW - C Sep-19 8603 PINES PLACE - C Aug-19 8514 PINES PLACE - C Oct-19 8026 TWEFLTH FAIRWAY - C Oct-19 SUNNY SHORES - C Oct-19 PINE ECHO - C Oct-19 PINES PLACE - C Nov-19 7011 FM 1960 - C Dec-19 19514 SANDY SHORE - C Dec-19 20914 ATASCOCITA POINT - C Dec-19 20123 SUNNY SHORES - C Jan-20 8423 ATSCOCITA LAKE WAY - C Jan-20 8423 ATSCOCITA LAKE WAY - C Jan-20 7503 KINGS RIVER - C Jan-20 7702 PINEHURST SHADOW - C Feb-20 8015 SEVENTEENTH GREEN - C Feb-20 19503 ATASCOCITA SHORES - I Jan-20 8318 BUNKER BEND - C Dec-19 20266 IVY POINT - C Jan-20 8727 PINES PLACE - C Mar-20 80503 PINES PLACE - C Amr-20 80503 PINES PLACE - C Apr-20 8114 PINE GREEN - C	\$10,641.36 \$5,173.78 \$4,298.80 \$4,164.82 \$2,476.59 \$2,893.00 \$27,052.51 \$8,828.37 \$3,340.57 \$4,932.70 \$4,088.15 \$3,494.87 \$2,375.39 \$4,031.01 \$3,475.19 \$5,211.67 \$8,899.16 \$3,740.17 \$3,834.88 \$3,246.32 \$5,074.19 \$2,887.00 \$3,289.96 \$3,466.05
Jul-19 KINGS PARKWAY FV - C Aug-19 8742 TIMBER VIEW - C Sep-19 8603 PINES PLACE - C Aug-19 8514 PINES PLACE - C Oct-19 8026 TWEFLTH FAIRWAY - C Oct-19 SUNNY SHORES - C Oct-19 PINE ECHO - C Oct-19 PINES PLACE - C Nov-19 7011 FM 1960 - C Dec-19 19514 SANDY SHORE - C Dec-19 20914 ATASCOCITA POINT - C Dec-19 20123 SUNN Y SHORES - C Jan-20 8423 ATSCOCITA LAKE WAY - C Jan-20 8727 PINES PLACE - I Jan-20 7503 KINGS RIVER - C Jan-20 7702 PINEHURST SHADOW - C Feb-20 8015 SEVENTEENTH GREEN - C Feb-20 19503 ATASCOCITA SHORES - I Jan-20 8727 PINES PLACE - C Jan-20 8727 PINES PLACE - C Mar-20 8015 SIVENTEENTH GREEN - C Feb-20 19503 ATASCOCITA SHORES - I Jan-20 8727 PINES PLACE - C Mar-20 8020 ATASCOCITA SHORES - C Mar-20 8727 PINES PLACE - C Mar-20 88015 PINES PLACE - C Mar-20 88014 PINES GREEN - C May-20 7811 TAMARRON COURT - C	\$10,641.36 \$5,173.78 \$4,298.80 \$4,164.82 \$2,476.59 \$2,893.00 \$27,052.51 \$8,828.37 \$3,340.57 \$4,932.70 \$4,088.15 \$3,494.87 \$2,375.39 \$4,031.01 \$3,475.19 \$5,211.67 \$8,899.16 \$3,740.17 \$3,834.88 \$3,246.32 \$5,074.19 \$2,887.00 \$3,289.96 \$3,466.05 \$8,874.93
Jul-19 KINGS PARKWAY FV - C Aug-19 8742 TIMBER VIEW - C Sep-19 8603 PINES PLACE - C Aug-19 8514 PINES PLACE - C Oct-19 8026 TWEFLTH FAIRWAY - C Oct-19 SUNNY SHORES - C Oct-19 PINE ECHO - C Oct-19 PINES PLACE - C Nov-19 7011 FM 1960 - C Dec-19 19514 SANDY SHORE - C Dec-19 19514 SANDY SHORE - C Dec-19 20914 ATASCOCITA POINT - C Dec-19 20123 SUNN Y SHORES - C Jan-20 8423 ATSCOCITA LAKE WAY - C Jan-20 8727 PINES PLACE - I Jan-20 7503 KINGS RIVER - C Jan-20 7702 PINEHURST SHADOW - C Feb-20 8015 SEVENTEENTH GREEN - C Feb-20 19503 ATASCOCITA SHORES - I Jan-20 8727 PINES PLACE - C Jan-20 8727 PINES PLACE - C Mar-20 8737 PINES PLACE - C Mar-20 8737 PINES PLACE - C Mar-20 8747 PINES PLACE - C Mar-20 8747 PINES PLACE - C Mar-20 8757 PINES PLACE - C Mar-20 7811 PINES PLACE - C Mar-20 8737 PINES PLACE - C Mar-20 8741 PINE GREEN - C May-20 7811 TAMARRON COURT - C May-20 7811 TAMARRON COURT - C	\$10,641.36 \$5,173.78 \$4,298.80 \$4,164.82 \$2,476.59 \$2,893.00 \$27,052.51 \$8,828.37 \$3,340.57 \$4,088.15 \$3,494.87 \$2,375.39 \$4,031.01 \$3,475.19 \$5,211.67 \$8,899.16 \$3,740.17 \$3,834.88 \$3,246.32 \$5,074.19 \$2,887.00 \$3,289.96 \$3,466.05 \$8,874.93 \$3,317.36
Jul-19 KINGS PARKWAY FV - C Aug-19 8742 TIMBER VIEW - C Sep-19 8603 PINES PLACE - C Aug-19 8614 PINES PLACE - C Oct-19 8026 TWEFLTH FAIRWAY - C Oct-19 SUNNY SHORES - C Oct-19 PINE ECHO - C Oct-19 PINE ECHO - C Oct-19 PINES PLACE - C Nov-19 7011 FM 1960 - C Dec-19 19514 SANDY SHORE - C Dec-19 20914 ATASCOCITA POINT - C Dec-19 20123 SUNN Y SHORES - C Jan-20 8423 ATSCOCITA LAKE WAY - C Jan-20 20415 WOODSONG - I Jan-20 8727 PINES PLACE - I Jan-20 7702 PINEHURST SHADOW - C Feb-20 8015 SEVENTEENTH GREEN - C Feb-20 19503 ATASCOCITA SHORES - I Jan-20 8727 PINES PLACE - C Mar-20 20220 ATASCOCITA SHORES - C Mar-20 20220 ATASCOCITA SHORES - C Mar-20 8503 PINES PLACE - C Mar-20 8503 PINES PLACE - C Mar-20 8707 PINES PLACE - C May-20 7811 TAMARRON COURT - C May-20 19510 SWEETGUM FOREST - C May-20 19510 SWEETGUM FOREST - C	\$10,641.36 \$5,173.78 \$4,298.80 \$4,164.82 \$2,476.59 \$2,893.00 \$27,052.51 \$8,828.37 \$3,340.57 \$4,932.70 \$4,088.15 \$3,494.87 \$2,375.39 \$4,031.01 \$3,475.19 \$5,211.67 \$8,899.16 \$3,740.17 \$3,834.88 \$3,246.32 \$5,074.19 \$2,887.00 \$3,289.96 \$3,466.05 \$8,874.93 \$3,311.36 \$2,152.24
Jul-19 KINGS PARKWAY FV - C Aug-19 8742 TIMBER VIEW - C Sep-19 8603 PINES PLACE - C Aug-19 8514 PINES PLACE - C OCt-19 8026 TWEFLTH FAIRWAY - C OCt-19 SUNNY SHORES - C OCt-19 PINE ECHO - C OCt-19 PINES PLACE - C NOv-19 7011 FM 1960 - C Dec-19 19514 SANDY SHORE - C Dec-19 20914 ATASCOCITA POINT - C Dec-19 20914 ATASCOCITA POINT - C Jan-20 8423 ATSCOCITA LAKE WAY - C Jan-20 8423 ATSCOCITA LAKE WAY - C Jan-20 702 PINES PLACE - I Jan-20 7702 PINEHURST SHADOW - C Feb-20 8015 SEVENTEENTH GREEN - C Feb-20 19503 ATASCOCITA SHORES - I Jan-20 8727 PINES PLACE - C Jan-20 8727 PINES PLACE - C Feb-20 19503 ATASCOCITA SHORES - I Jan-20 8738 BUNKER BEND - C Dec-19 20266 IVY POINT - C Jan-20 8727 PINES PLACE - C Mar-20 8039 PINES PLACE - C Mar-20 8503 PINES PLACE - C Mar-20 8707 PINES GREEN - C May-20 7811 TAMARRON COURT - C May-20 7870 PINES PLACE - I May-20 8707 PINES PLACE - I	\$10,641.36 \$5,173.78 \$4,298.80 \$4,164.82 \$2,476.59 \$2,893.00 \$27,052.51 \$8,828.37 \$3,340.57 \$4,932.70 \$4,088.15 \$3,494.87 \$2,375.39 \$4,031.01 \$3,475.19 \$5,211.67 \$8,899.16 \$3,740.17 \$3,834.88 \$3,246.32 \$5,074.19 \$2,887.00 \$3,289.96 \$3,466.05 \$8,874.93 \$3,317.36 \$2,152.24 \$3,768.72
Jul-19 KINGS PARKWAY FV - C Aug-19 8742 TIMBER VIEW - C Sep-19 8603 PINES PLACE - C Aug-19 8614 PINES PLACE - C Oct-19 8026 TWEFLTH FAIRWAY - C Oct-19 SUNNY SHORES - C Oct-19 PINE ECHO - C Oct-19 PINE ECHO - C Oct-19 PINES PLACE - C Nov-19 7011 FM 1960 - C Dec-19 19514 SANDY SHORE - C Dec-19 20914 ATASCOCITA POINT - C Dec-19 20123 SUNN Y SHORES - C Jan-20 8423 ATSCOCITA LAKE WAY - C Jan-20 20415 WOODSONG - I Jan-20 8727 PINES PLACE - I Jan-20 7702 PINEHURST SHADOW - C Feb-20 8015 SEVENTEENTH GREEN - C Feb-20 19503 ATASCOCITA SHORES - I Jan-20 8727 PINES PLACE - C Mar-20 20220 ATASCOCITA SHORES - C Mar-20 20220 ATASCOCITA SHORES - C Mar-20 8503 PINES PLACE - C Mar-20 8503 PINES PLACE - C Mar-20 8707 PINES PLACE - C May-20 7811 TAMARRON COURT - C May-20 19510 SWEETGUM FOREST - C May-20 19510 SWEETGUM FOREST - C	\$10,641.36 \$5,173.78 \$4,298.80 \$4,164.82 \$2,476.59 \$2,893.00 \$27,052.51 \$8,828.37 \$3,340.57 \$4,932.70 \$4,088.15 \$3,494.87 \$2,375.39 \$4,031.01 \$3,475.19 \$5,211.67 \$8,899.16 \$3,740.17 \$3,834.88 \$3,246.32 \$5,074.19 \$2,887.00 \$3,289.96 \$3,466.05 \$8,874.93 \$3,311.36 \$2,152.24
Jul-19 KINGS PARKWAY FV - C Aug-19 8742 TIMBER VIEW - C Sep-19 8603 PINES PLACE - C Aug-19 8514 PINES PLACE - C Oct-19 8026 TWEFLTH FAIRWAY - C Oct-19 SUNNY SHORES - C Oct-19 PINE ECHO - C Oct-19 PINE ECHO - C Oct-19 19514 SANDY SHORE - C Dec-19 19514 SANDY SHORE - C Dec-19 20914 ATASCOCITA POINT - C Dec-19 20123 SUNN Y SHORES - C Jan-20 8423 ATSCOCITA LAKE WAY - C Jan-20 20415 WOODSONG - I Jan-20 8727 PINES PLACE - I Jan-20 7702 PINEHURST SHADOW - C Feb-20 8015 SEVENTEENTH GREEN - C Feb-20 8015 SEVENTEENTH GREEN - C Feb-20 19503 ATASCOCITA SHORES - I Jan-20 8727 PINES PLACE - C Mar-20 20220 ATASCOCITA SHORES - C Mar-20 8727 PINES PLACE - C Mar-20 8737 PINES PLACE - C Mar-20 8737 PINES PLACE - C Mar-20 8738 PINES PLACE - C Mar-20 8739 PINES PLACE - C Mar-20 8739 PINES PLACE - C Mar-20 8730 PINES PLACE - C Mar-20 8730 PINES PLACE - C May-20 19510 SWEETGUM FOREST - C May-20 19510 SWEETGUM FOREST - C May-20 20119 ATASCOCITA SHORES - I May-20 20119 ATASCOCITA SHORES - I	\$10,641.36 \$5,173.78 \$4,298.80 \$4,164.82 \$2,476.59 \$2,893.00 \$27,052.51 \$8,828.37 \$3,340.57 \$4,038.15 \$3,494.87 \$2,375.39 \$4,031.01 \$3,475.19 \$5,211.67 \$8,899.16 \$3,740.17 \$3,834.88 \$3,246.32 \$5,074.19 \$2,887.00 \$3,289.96 \$3,466.05 \$8,874.93 \$3,317.36 \$2,152.24 \$3,768.72 \$3,083.68
Jul-19 KINGS PARKWAY FV - C Aug-19 8742 TIMBER VIEW - C Sep-19 8603 PINES PLACE - C Aug-19 8514 PINES PLACE - C OCt-19 8026 TWEFLTH FAIRWAY - C OCt-19 SUNNY SHORES - C OCt-19 PINE ECHO - C OCt-19 PINES PLACE - C NOv-19 7011 FM 1960 - C Dec-19 19514 SANDY SHORE - C Dec-19 20914 ATASCOCITA POINT - C Dec-19 20914 ATASCOCITA POINT - C Jan-20 8423 ATSCOCITA LAKE WAY - C Jan-20 8423 ATSCOCITA LAKE WAY - C Jan-20 702 PINES PLACE - I Jan-20 7702 PINEHURST SHADOW - C Feb-20 8015 SEVENTEENTH GREEN - C Feb-20 19503 ATASCOCITA SHORES - I Jan-20 8727 PINES PLACE - C Jan-20 8727 PINES PLACE - C Feb-20 19503 ATASCOCITA SHORES - I Jan-20 8738 BUNKER BEND - C Dec-19 20266 IVY POINT - C Jan-20 8727 PINES PLACE - C Mar-20 8039 PINES PLACE - C Mar-20 8503 PINES PLACE - C Mar-20 8707 PINES GREEN - C May-20 7811 TAMARRON COURT - C May-20 7870 PINES PLACE - I May-20 8707 PINES PLACE - I	\$10,641.36 \$5,173.78 \$4,298.80 \$4,164.82 \$2,476.59 \$2,893.00 \$27,052.51 \$8,828.37 \$3,340.57 \$4,932.70 \$4,088.15 \$3,494.87 \$2,375.39 \$4,031.01 \$3,475.19 \$5,211.67 \$8,899.16 \$3,740.17 \$3,834.88 \$3,246.32 \$5,074.19 \$2,887.00 \$3,289.96 \$3,466.05 \$8,874.93 \$3,317.36 \$2,152.24 \$3,768.72

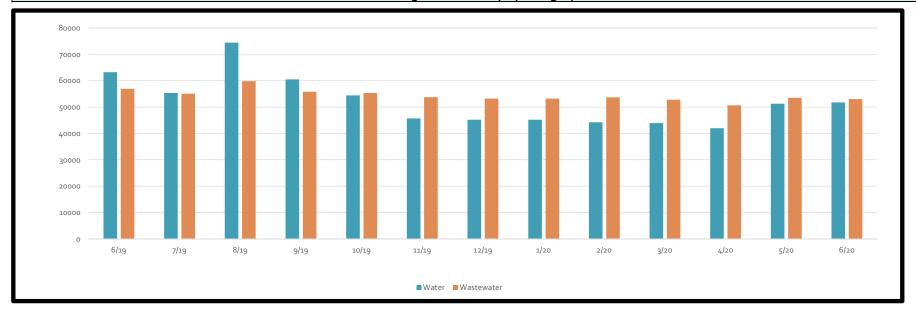
	SEWER LINE REPAIRS	
REPAIR		
DATE	ADDRESS	COST
	3 FAIRWAY ISLAND - C	\$2,860.0
Jun-15 2001	9 SWEETGUM FOREST - C	\$4,083.2
	LAKE MIST - C	\$3,085.0
	F COURSE STORM LINE	\$9,459.6
	4 ALLEGRO SHORES - C	\$5,720.3
	1 PERRYOAK - C	\$3,025.0
	REBAWOOD - C	\$8,307.7
Nov-15 8218	AMBER COVE - I	\$2,731.4
Dec-15 2001	4 EIGHTEENTH FAIRWAY - C	\$37,580.5
1100-13 2001	4 EIGHTEENTH FAIRWAT - C	\$3,200.8
Jun-16 LIFT		\$2,453.9
Jun-16 PUR	CHASED 18" CHECK VALVE	\$14,522.3
Jun-16 8307	REBAWOOD - I	\$3,090.5
	PINE GREEN - I	\$2,223.1
Jul-16 GIS	Survey	\$5,780.0
Aug-16 GIS		\$7,760.0
Sep-16 GIS		\$2,760.0
	BUNKER BEND - C	\$3,502.4
	3 SPOONWOOD - C	\$2,626.8
Feb-17 1970	6 FAIRWAY ISLAND - C	\$4,876.6
	3 SPOONWOOD - I	\$2,531.2
	BUNKER BEND - C	\$2,750.0
	2 ATASCOCITA SHORES - C	\$2,750.0
May-17 2030	3 SPOONWOOD - C	\$2,026.2
Aug-17 2121	9 KINGS RIVER POINT	\$6,100.0
Aug-17 2121	9 KINGS RIVER POINT	\$4,535.5
Dec-17 8318	BUNKER BEND	\$38,222.1
May-18 8731	PINES PLACE	\$9,578.1
Aug-18 8743	PINES PLACE	\$5,679.0
Jan-19 SUN	NY SHORES	\$7,579.1
	9 KINGS RIVER POINT	\$8,863.2
Jun-19 SUN	NY SHORES;COUNTRY CLUB	\$59,876.3
Jun-19 COU	NTRY CLUB	\$6,291.9
Aug-18 TWE	LFTH FAIRWAY;FAIRWAY ISLAND	\$4,988.5
Jul-19 DIST	RICT AREA - TV STORM LINES	\$3,834.3
Oct-19 8743	PINES PLACE - SEWER MAIN	\$68,934.4
Nov-19 7927	FM 1960 EAST - C	\$4,380.7
TOT	AL	\$368,570.6



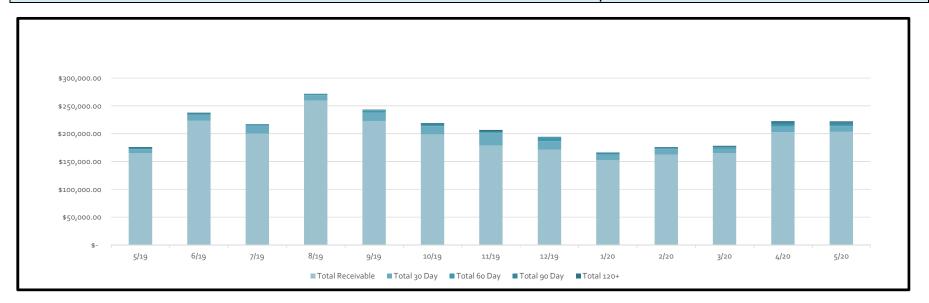
Billing Summary

Description	Jun-19	Э	Jun-20
Number of Accounts Billed	1939	Э	1924
Avg Water Use for Accounts Billed in gallor	18,785		15 , 666
Total Billed	\$ 226,576	\$	200,807
Total Aged Receivables	\$ (3,628) \$	2,315
Total Receivables	\$ 222,948	\$	203,122

12 Billing Month History by Category



12 Month Accounts Receivable and Collections Report



Date	Total Receivable	Total 30 Day	Total 6o Day	Total 90 Day	Total 120+
5/19	\$ 164,661.93	\$ 7,682.97	\$ 952.62	\$ 1,055.39	\$ 1,696.80
6/19	\$ 222,948.34	\$ 10,771.93	\$ 1,648.30	\$ 540.87	\$ 1,690.71
7/19	\$ 200,013.59	\$ 14,557.97	\$ 2,149.42	\$ 337.46	\$ 254.42
8/19	\$ 259,231.98	\$ 9,810.13	\$ 1,129.24	\$ 1,145.46	\$ 442.83
9/19	\$ 222,838.20	\$ 14,955.34	\$ 3,500.25	\$ 756.35	\$ 1,163.10
10/19	\$ 198,546.91	\$ 14,665.85	\$ 1,671.79	\$ 3,210.93	\$ 1,005.36
11/19	\$ 178,934.13	\$ 22,082.96	\$ 1,724.05	\$ 487.88	\$ 3,357.68
12/19	\$ 171,123.87	\$ 15,326.79	\$ 6,626.62	\$ 687.66	\$ 591.84
1/20	\$ 152,083.04	\$ 10,418.05	\$ 1,211.42	\$ 1,504.27	\$ 821.87
2/20	\$ 162,413.62	\$ 9,932.71	\$ 1,627.97	\$ 578.50	\$ 1,537.97
3/20	\$ 164,854.93	\$ 7,819.59	\$ 3,106.30	\$ 1,010.12	\$ 1,589.80
4/20	\$ 202,578.21	\$ 10,531.23	\$ 4,361.57	\$ 1,990.55	\$ 2,929.71
5/20	\$ 203,121.81	\$ 10,299.91	\$ 3,945.39	\$ 2,185.43	\$ 2,618.70

Board Consideration to Write Off	\$0.00	
Board Consideration Collections	\$634.26	7/13/2020
Delinquent Letters Mailed	116	6/8/2020
Delinquent Tags Hung		
Disconnects for Non Payment		



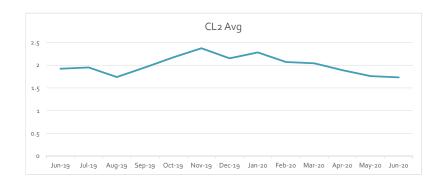
Water Production and Quality

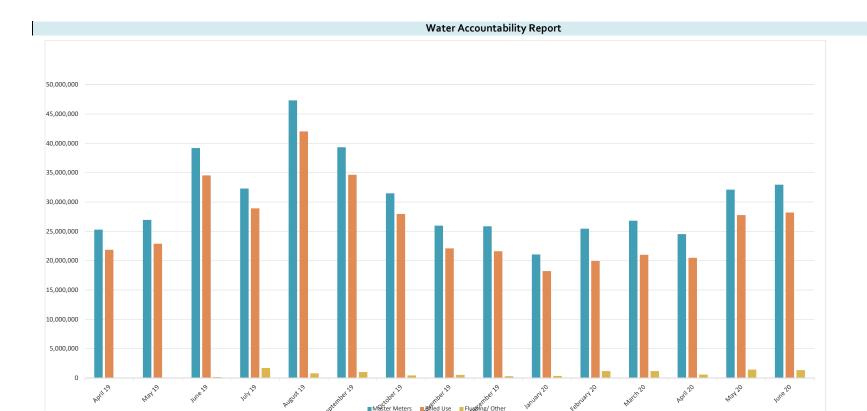
Water Quality Report - Disinfection Monitoring

Current Annual Avg

2.00

Date	CL ₂ Avg
Jun-19	1.92
Jul-19	1.95
Aug-19	1.74
Sep-19	1.95
Oct-19	2.17
Nov-19	2.37
Dec-19	2.15
Jan-20	2.28
Feb-20	2.07
Mar-20	2.04
Apr-20	1.89
May-20	1.76
Jun-20	1.73





Water Accountability Report Historical

						7				
Month	Read Date	Number of Connections	Master Meters	Billed Use	Flushing/ Other	Gal.s Loss (-)	Accounted For %	Annual Running Avg		
Apr-19	4/23/19	1936	25,277,000	21,861,000	60,000	3,476,000	87%			
May-19	5/22/19	1936	26,954,000	22,903,000	82,100	4,133,100	85%			
Jun-19	6/25/19	1938	39,211,000	34,545,000	171,937	4,837,937	89%			
Jul-19	7/23/19	1937	32,292,000	28,909,000	1,701,500	5,084,500	95%			
Aug-19	8/27/19	1937	47,326,000	42,041,000	806,000	6,091,000	91%			
Sep-19	9/26/19	1937	39,323,000	34,644,000	1,018,240	5,697,240	91%			
Oct-19	10/25/19	1939	31,467,000	27,965,000	439,897	3,941,897	90%			
Nov-19	11/25/19	1940	25,973,000	22,086,000	536,280	4,423,280	87%			
Dec-19	12/26/19	1941	25,874,000	21,610,000	302,800	4,566,800	85%			
Jan-20	1/24/20	1941	21,056,000	18,231,000	365,600	3,190,600	88%			
Feb-20	2/25/20	1941	25,457,000	19,938,000	1,192,800	6,711,800	83%			
Mar-20	3/26/20	1942	26,814,000	21,018,000	1,182,250	6,978,250	83%			
Apr-20	4/24/20	1942	24,527,000	20,481,000	574,600	4,620,600	86%			
May-20	5/27/20	1943	32,118,000	27,778,000	1,424,145	5,764,145	91%			
Jun-20	6/25/20	1944	32,954,000	28,214,000	1,342,000	6,082,000	90%			

*90000 drain gst

*Mics Leaks caused by contractors

*Interconnect open with HC151 by contractor

*FV leak on FM 1960

INFRAMARK, LLC 10 Jul 2020 10:41:25AM CST Go Green! Think before you print.

DISTRICT: HARRIS COUNTY MUD 132

INVOICE NO. 1130163 - DETAIL

INVOICE DATE: 7/9/2020

Work Type / Sub	Date	WO	Address	Task Details	Equipment	Labor	Materials/Other	Sales Tax	Total Costs	B/C
Category	Complete	Number			Costs	Costs	Service Costs	Total		
				WP Total	\$1,091.66	\$4,021.43	\$850.40	\$0.00	\$5,963.48	
Sewer Tap Inspection										
Inspections										
	6/19/2020		7710 Pine Green Ln	Sewer Tap Line Inspection - Residential;	\$0.00	\$0.00	\$50.00	\$0.00	\$50.00	N
				Inspections Total	\$0.00	\$0.00	\$50.00	\$0.00	\$50.00	
				TS Total	\$0.00	\$0.00	\$50.00	\$0.00	\$50.00	
				Invoice Total	\$11,999.82	\$23,367.18	\$45,968.39	\$0.00	\$81,335.39	

HC 132 Pymts for 5/1/19 - 5/31/19

Mail	Web - CC	219	Instapay 11	IVR - CC 34	Web-Eck	Web - Eck 83	Bank ACH 378	54	Uscan 472	Jreceivable 393	Wa
							Total Pa	yments	1746		
					HC 132 Pvmts fo	r 6/1/19 - 6/30/19					
	Torre 1										
Mail	Web - CC	CC ACH	CC Instapay	IVR - CC	Web-Eck 88	Instapay-Eck 2	Bank ACH	IVR - Eck	Uscan 480	Jreceivable	Wa
	, ,-									, ,,,,,	
							Total Pa	yments	1767		
				1	HC 132 Pymts fo	or 7/1/19 - 7/31/19		,			
Web - CC	CC ACH	CC Instapay	IVR - CC	Web - Eck	Instapay - Eck	Bank ACH	IVR - Eck	Uscan	Jreceivable	Walk ins	1
177	120	18	39	86	1	380	55	494	417	8	
							Total Pa	yments	1795		
					HC 132 Pymts fo	or 8/1/19 - 8/31/19					
Web - CC	CC ACH	CC Instapay	IVR - CC	Web - Eck	Instapay - Eck	Bank ACH	IVR - Eck	Uscan	Jreceivable	Walk ins]
193	120	21	50	82	3	383	42	500	406	8	1
							Total Pa	yments	1808		
				н	IC 122 Pumts for	10/1/19 - 10/31/19					
					. , ,						
Web - CC 202	121	CC Instapay 16	IVR - CC	Web - Eck	Instapay - Eck	Bank ACH 385	IVR - Eck	Uscan 485	Jreceivable 378	Walk ins	ł
				. ,-					•		•
							Total Pa	yments	1812		
				Н	IC 132 Pymts for	11/1/19 - 11/30/19					
Web - CC	CC ACH	CC Instapay	IVR - CC	Web - Eck	Instapay - Eck	Bank ACH	IVR - Eck	Uscan	Jreceivable	Walk ins	ì
200	121	19	38	82	1	387	56	459	385	5	
							Total Pa	yments	1753		
				Н	IC 132 Pymts for	12/1/19 - 12/31/19					
Web - CC		CC Instapay	IVR - CC		Instapay - Eck		IVR - Eck	Uscan	Jreceivable	Walk ins	1
216	118	20	51	82	5	382	50	508	401	6	J
							Total Pa	yments	1839		
				1	HC 132 Pymts fo	or 1/1/20 - 1/31/20					
Web - CC		CC Instapay	IVR - CC		Instapay - Eck	Bank ACH	IVR - Eck	Uscan	Jreceivable	Walk ins	1
228	119	20	58	97	6	387	57	456	409	7	ı
					JC ann Dumt-f-	r 2/1/20 - 2/28/20	Total Pa	yments	1844		
Web - CC	CC ACH	CC Instapay	IVR - CC	Web - Eck	Instapay - Eck	Bank ACH	IVR - Eck	Uscan 470	Jreceivable 365	Walk ins	l
203	-51	-/	40	39		330	3/				
							Total Pa	yments	1768		
					HC 132 Pymts fo	or 3/1/20 - 3/31/20					
Web - CC	CC ACH	CC Instapay	IVR - CC	Web - Eck	Instapay - Eck	Bank ACH	IVR - Eck	Uscan	Jreceivable	Walk ins	ì
198	128	18	52	104	3	401	53	441	384	9]
							Total Pa	yments	1791		
					HC 122 Pumte fo	r 4/1/20 - 4/30/20					
Web - CC	CC ACH	CC Instapay	IVR - CC	Web - Eck	Instapay - Eck	Bank ACH	IVR - Eck	Uscan	Jreceivable 401	Walk ins	ł
*34	120	-0	44	- 94		405	. 44	+34	4		
					HC 132 Pymts fo	or 5/1/20 - 5/31/20	Total Pa	yments	1759		
		her .	n/p c-		- /		I nen e :				,
Web - CC 201	127	CC Instapay	IVR - CC	Web - Eck	Instapay - Eck	Bank ACH 409	IVR - Eck	Uscan 414	Jreceivable 410	Walk ins	
											•
				H	HC 132 Pymts fo	r 6/1/20 - 6/30/20	Total Pa	yments	1763		
W-L		he In. :	IVD CC				nm = :	I 11-	llares	1 W-1' '	1
Web - CC	230	CC Instapay 16	IVR - CC	Web - Eck	Instapay - Eck	Bank ACH	IVR - Eck	Uscan 447	Jreceivable 416	Walk ins	l
											•
							Total Pa	yments	1805		
/eb - CC =	Customer	made a cred	it card payme	nt online				,	-		
C ACH =	Customers	set up for re	it card payme	with their c	redit card payment with cr	adit card		,			

Instapp Eck. Costomer used the scan code on bill to make a payment with check

Bank ACH = Customer used the scan code on bill to make a payment with check

Bank ACH = Customer used a payment by check by phone

Uscan = Customer made a payment by check by phone

Uscan = Customer mailed in payment the CPO Box on remit stub

Uscan = Customer has set up payment through their bank and it is a wire transfer

Walk-in = Customer came in to one of our payment diffices and made payment with check, cashiers check or money order

Sample	PWSID	PWS Name	Sample Site	County	Collection	Collection	Collector	Analysis	System	Sample	Source	Chlorine	Total	E. coli
ID	TWOID	1 110 Hame	Gumpie Gite	Journey	Date	Time	Concotor	Time	Type	Туре	- Jourse	mg/L	Coliform	2. 0011
6200461	1010616	HC MUD 132	7722 Twelth Fairway	Harris	6/3/2020	12:19	RD	18:15	Public	Distribution	Well	1.2	not found	not found
6200462	1010616	HC MUD 132	20327 Sunny Shore	Harris	6/3/2020	12:28	RD	18:15	Public	Distribution	Well	1.1	not found	not found
6200463	1010616	HC MUD 132	20335 Atascocita Shores	Harris	6/3/2020	12:35	RD	18:15	Public	Distribution	Well	1.12	not found	not found
6200464	1010616	HC MUD 132	8338 Bunker Bend	Harris	6/3/2020	12:42	RD	18:15	Public	Distribution	Well	0.82	not found	not found
6200465	1010616	HC MUD 132	8702 Summit Pines	Harris	6/3/2020	12:49	RD	18:15	Public	Distribution	Well	1.08	not found	not found
6201070	1010616	HC MUD 132	7722 Twelfth Fairway	Harris	6/8/2020	9:12	AH	15:40	Public	Distribution	Well	1.06	not found	not found
6201071	1010616	HC MUD 132	Woods on Fairway 16	Harris	6/8/2020	9:19	AH	15:40	Public	Distribution	Well	1.45	not found	not found
6201072	1010616	HC MUD 132	8602 Pine Shores	Harris	6/8/2020	9:24	AH	15:40	Public	Distribution	Well	1.49	not found	not found
6201073	1010616	HC MUD 132	8702 Summit Pines	Harris	6/8/2020	9:30	AH	15:40	Public	Distribution	Well	1.38	not found	not found
6201082	1010616	HC MUD 132	7068 FM 1960 24 Fitness	Harris	6/8/2020	10:30	AH	15:40	Public	Distribution	Well	1.38	not found	not found



ENGINEER'S REPORT

Date:

July 16, 2020

To:

Harris County MUD No. 132 Board of Directors

From:

Nicholas N. Bailey, P.E.

BGE, Inc.

7. Approve Engineer's Report:

a. Annual Tank Evaluations: Update

Tank	Next	Age/Last	Comments
	Evaluation	Recoat	
WP2 welded GST	Mar-21	2011/2012	2020: Interior and exterior inspected. Consider full rehab within 2-3 years.
WP1 HPT1	Aug-20	1997/2018	2019: Exterior and interior. Good overall condition.
WP1 HPT3	Aug-20	2010/2018	2019: Exterior and interior. Good overall condition.
WP1 bolted GST	Aug-20	1996/2018	2019: Exterior and interior. Good overall condition.
WP2 HPT1	Sep-20	2014/2014	2019: Overall fair exterior condition with mild corrosion along the edges of saddles, piping and flanges. Exterior inspection only.
WP1 HPT2	Sep-20	1998/2010	2019: Exterior only. Good overall condition.
WP2 bolted GST	Sep-20	1994/Unknown	2019: Overall fair exterior condition with mild corrosion present. Exterior inspection only.
WP1 welded GST	Sep-20	2010/2010	2019: Exterior only. Fair overall condition.
WP2 HPT2	TBD	2019	Installed in October 2019

We are due to perform the annual tank inspections at both water plants later this summer.

b. Capital Improvement Projects:

A schedule for the current projects is attached. Also attached is an updated draft of the Capital Improvements Plan.

Engineer's Report Harris County MUD No. 132 July 16, 2020 Page 2 of 3

i. Water Plant No. 2 HPT Addition: Update

The contractor is addressing the final punchlist items, including making repairs to the brick fence.

ii. Waterline Replacement, Phase 1: ACTION ITEM

The contractor (McKinney Construction) has switched over the residential service connections to the new water lines, and they are now making repairs to the areas that were disturbed by construction. We are presenting and recommending payment of Pay Estimate No. 5 in the amount of \$70,138.80 to McKinney Construction, Inc. (copy attached).

iii. Waterline Replacement, Phase 2: ACTION ITEM

We have completed preliminary design and have submitted plans for agency review. The scope of Phase II includes replacement of the waterlines in the Pinehurst of Atascocita Sect 2, Atascocita Villas Sect 1, Club Point at Pinehurst of Atascocita Sect 3, and Atascocita Shores Section 2 platted subdivision sections. We request the Board's authorization to advertise for bids pending completion of final design.

iv. Rehabilitation of Lift Station Nos. 2 and 3: Update

We are finishing up design work on this project and plan to start advertising for bid next month. Construction will include a new electrical control panel and wet well equipment at Lift Station No. 3, per request of the Operator.

v. Storm Sewer Drainage in front of The Overlook: Update

We are combining our survey data on the private storm sewer system in front of The Overlook with the information provided by Magnaflow, to provide a complete record of the work the MUD has performed in this area. We will prepare an updated overall exhibit on the area when complete.

Engineer's Report Harris County MUD No. 132 July 16, 2020 Page 3 of 3

c. Golf Course Drainage: Update

We have received a proposal from Stuckey's in the amount of \$28,961.34 (see attached) for repairs to the failed concrete slope paving area at the drainage channel near the wooden bridge. Per discussions at last month's meeting, we recommend holding this proposal until further information is obtained regarding ownership of the pipelines in this area. We have received maps from Centerpoint Energy for this area and have put in a "one-call" request to have the area staked.

Below is our list of areas of potential drainage improvements:


- 1. Drainage and slope pavement failure near wooden bridge.
- 2. Shore Hole No. 2 Lengthen swale, possibly replace inlet.
- 3. Intersection of 12th Fairway Ln. and 17th Green Dr. Two 48" storm sewer pipes connect to a 60" pipe. Analyzing storm sewer system and street elevations for overflow patterns and capacity, including upstream areas of the storm sewer system.
- 4. Golf Course at Spoonwood Drive and Atascocita Shore Evaluate capacity of existing storm sewer system, and consider possibility of providing berm along golf course area on west side of Spoonwood to help prevent overflow into houses to the north.
- 5. Shore Hole Nos. 4 and 5 Drainage behind homes on Kings Crown Ct.
- d. Atascocita Joint Operations Board: Update

The board meets next Tuesday.

- e. Development Plan Reviews: No Updates
- f. Review and Authorize Capacity Commitments: No Updates

ACTION ITEMS:

- 1. Approve Pay Estimate No. 4 to McKinney Construction, Inc. for Waterline Replacement, Phase 1.
- 2. Authorize advertisement for bids on the Waterline Replacement, Phase 2 project pending completion of final design.





July 14, 2020

Harris County MUD No. 132 c/o Myrtle Cruz Inc 3401 Louisiana Street, Suite 400 Houston, Texas 77002

Attention: Karrie Kay

Re: Pay Estimate No. 5

Harris County MUD 132 Waterline Replacement Phase 1 BGE Job No. 5855-00

Dear Ms. Kay:

Enclosed herewith is Pay Estimate No. 5 from McKinney Construction, Inc. for work performed on the referenced project for the period indicated. I have reviewed the quantities completed and submitted for payment, and recommend that this estimate be processed for payment. The enclosed estimate is for your further handling and processing.

Should you have any questions regarding this pay estimate, please contact me at 281-558-8700.

Sincerely,

Gary L. Goessler, PE

Project Manager, Construction Management

TBPE Registration No. F-1046

cc:

Samih Baaklini – McKinney Construction, Inc. Kathleen Ellison – Norton Rose Fulbright US LLP Jane Maher – Norton Rose Fulbright US LLP Nick Bailey, PE – BGE

Kyle Adams, PE - BGE

G:\TXH\Projects\Districts\HCMUD132\5855-00 HCMUD132 WL Rplcmt PH1\08 Constr\07 Pay Est\PE5.doc

Waterline Replacement Phase 1

Owner	
Owner:	

Harris County MUD No. 132

c/o Myrtle Cruz Inc

Attention:

3401 Louisiana Street, Suite 400

Karrie Kay

70,138.80

Houston, Texas 77002

	, 4,0,14,011.	1 SMITT	Citaly
Pay Estimat	e No.	5	
Original Cor	ntract Amount:	\$	918,247.00
Change Ord	lers:	\$	34)
Current Con	tract Amount:	\$	918,247.00
Completed t	o Date:	\$	858,027.00
Retainage	10%	\$	85,802.70
Balance:		\$	772,224.30
Less Previou	us Payments:	\$	702,085.50

Current Payment Due:

Contractor: McKinney Construction, Inc.

1955 West McKinney Street Houston, Texas 77019

Attention:

Samih Baaklini

BGE Job No.

5855-00

Estimate Period:

05/23/20 - 06/22/20

Contract Date:

November 27, 2019

Notice to Proceed:

January 6, 2020

Contract Time:

210 Calendar Days

Time Charged:

169 Calendar Days

Approved Extensions:

0 Calendar Days

Time Remaining:

41 Calendar Days

Recommended for Approval:

Gary L. Goessler, PE

Project Manager, Construction Management

TBPE Registration No. F-1046



PROPOSAL Outfall @ Insurance Building

June 18, 2020

Julie 18, 2020
HC MUD 132 C/O: Norton Rose Fulbright 1301 McKinney St, STE 5100 Houston, TX 77010 - 3031
Drainage Improvements – 1 LS @ \$28,961.34 / LS
Total \$28,961.34
Sales Tax (Not Included)
Sincerely,
Dillon Fulvio Project Manager
EXCLUDING ACTS OF UNCONTROLLABLE WEATHER, AND ASSUMING PROPER MAINTENANCE AFTER THE JOB, WE GUARANTEE OUR CLIENTS A SUCCESSFUL STAND OF GRASS

This proposal assumes ONE free mobilization, additional mobilizations at \$1,000.00

Proposal does not include long-term watering or maintenance of the project unless otherwise noted

THIS PROPOSAL WILL BE HONORED BY STUCKEY'S IF ACCEPTED WITHIN THIRTY (30) CALENDAR DAYS

Accepted this	day of	2020	TAX EXEMPT	YES	NO
Firm:			Title:		
Signature:			Print Name:		

Harris County Municipal Utility District No. 132 Capital Improvement Projects June 25, 2020

				June 25, 2020											
Facility Projects	2020 Estimated Construction Costs	Engineering and 15% Contingency	Total District Cost	Notes	Estimated Design Duration	Estimated Construction Duration	FYE 2021	FYE 2022	FYE 2023	FYE 2024	FYE 2025	FYE 2026	FYE 2027	FYE 2028	FYE 2029
/ater Plant No. 1 (8502 Rebawood)															
A Replace Bolted Steel GST with New GST	\$680,000	\$204,000	\$884,000	420,000-gallon tank, installed 1996, interior recoated 2018. Dependent on annual tank inspections. Consider welded steel or concrete for new GST. Cost includes \$25,000 for demolishing existing tank and mobilization, and welded steel tank.	120	210						\$1,043,120			
Recoat Interior of Bolted Steel GST	\$100,000	\$30,000	\$130,000	420,000-gallon tank. Interior recoated 2018. Dependent on annual tank inspection.	90	60								\$161,200	
Recoat Interior and Exterior of HPT No. 2	\$30,000	\$9,000	\$39,000	Installed 2011. Dependent on annual tank inspection.	90	60				\$43,680					
Recoat Interior & Exterior of Welded Steel GST	\$140,000	\$42,000	\$182,000	Installed 2011. Dependent on annual tank inspection.	90	90				\$203,840					
Recoat Interior and Exterior of HPT No. 1	\$30,000	\$9,000	\$39,000	20,000 gallon tank. Interior and exterior of both tanks recoated 2018. Dependent on annual tank inspections.	90	60									\$49,530
Recoat Interior and Exterior of HPT No. 3	\$30,000	\$9,000	\$39,000	20,000 gallon tank. Interior and exterior of both tanks recoated 2018. Dependent on annual tank inspections.	90	60									\$49,530
Replace Booster Pump No. 4	\$40,000	\$6,000	\$46,000	No current problems with pumps. Pump 1997, motor 2002 40HP, 750GPM. BP1-3 Replaced in 2011	0	30									\$58,420
Rehabilitate Water Well	\$200,000	\$60,000	\$260,000	Dependent on any noticed production issues and future well inspection.	60	90-120									\$330,200
ubtotal	\$1,050,000	\$309,000	\$1,359,000				\$0	\$0	\$0	\$247,520	\$0	\$1,043,120	\$0	\$161,200	\$0
(ater Plant No. 2 (19441 West Lake Houston Parkway)															
Recoat Exterior and Interior of Welded Steel GST	\$140,000	\$42,000	\$182,000	Installed 2012. 2020 Tank inspection: Poor overall inspection, corrosion present. Dependent on annual tank inspection.	90	90		\$192,920							
Recoat Above Ground Yard Piping	\$20,000	\$6,000	\$26,000	Yard piping near well is chipping. Would be combined with other rehab project.	15	30		\$27,560							
A Replace Bolted Steel GST with New GST	\$680,000	\$204,000	\$884,000	420,000-gallon tank, installed 1994. Interior recoated 2012. Dependent on annual tank inspections. Consider welded steel or concrete for new GST.Cost includes \$25,000 for demolishing existing tank and cost for welded steel tank.	120	210			\$963,560						
B Recoat Interior of Bolted Steel GST	\$100,000	\$30,000	\$130,000	Interior recoated 2012. Dependent on annual tank inspection.	90	60			\$141,700						
Recoat Interior and Exterior of HPT No. 1	\$30,000	\$9,000	\$39,000	20,000 gallon tank. Dependent on annual tank inspections.	90	60			,,,,,		\$44,850				
Replace Booster Pumps (X3)	\$165,000	\$50,000	\$215,000	No current problems. No. 1: pump 2006 (rebuilt), motor 2005, 40 Hp, 750GPM; No. 2: pump 1995, motor	0	30-60					\$ 11 ,030		\$260,150		
				2005 (rebuilt), 40Hp, 750GPM; No. 3: pump and motor 2006, 40Hp,750GPM. Cost includes review of headers for new pumps and electrical improvements.											
Replace Above Ground Yard Piping	\$80,000	\$24,000	\$104,000	Installed 1994.	60	60							\$125,840		
Rehabilitate Water Well	\$200,000	\$60,000	\$260,000	Dependent on any noticed production issues and future well inspection.	60	90-120								\$322,400	
Recoat Interior and Exterior of HPT No. 2	\$30,000	\$9,000	\$39,000	20,000 gallon tank, installed 2020. Dependent on annual tank inspections.	90	60									\$49,530
ıbtotal	\$1,445,000	\$434,000	\$1,879,000				\$0	\$220,480	\$1,105,260	\$0	\$44,850	\$0	\$385,990	\$322,400	\$49,530
/ater Distribution System (Not Related to Rehabilitation)						1	T .	T		1	ı		1	I .	T
FM 1960 Utility Relocation Project	\$759,786	\$114,000	\$873,786	TXDOT FM 1960 Utility Relocation			\$900,000								
ubtotal Vater Distribution System Rehabilitation	\$759,786	\$114,000	\$873,786				\$900,000	\$0	\$0	\$0	\$0	\$0	\$0	\$0	\$0
Pinehurst of Atascocita, Section 2	\$1,533,960	\$461,000	\$1,994,960	Approximately 15,182 LF		1	\$2,054,809	T	1	I					
Portion of Pinehurst of Atascocita, Sec. 3 Reserve "C" (Atascocita Villas, Section 1) (Club Point Not Included) Near PHA Sec 2	\$142,420	\$43,000	\$185,420	Approximately 449 LF			\$190,983								
Atascocita Shores, Sections 2	\$759,063	\$228,000	\$987,063	Approximately 6,200 LF	200	210	\$1,016,675								
Atascocita Shores, Sections 3	\$311,936	\$94,000	\$405,936	Approximately 867 LF				\$430,292							
Pinehurst of Atascocita, Section 1 - Phase 1	\$1,002,580	\$301,000	\$1,303,580	Approximately 14,493 LF Approximately 650 LF	200	210		\$1,381,794							
Pinehurst of Atascocita, Section 9 (Pinehurst Section 1, Reserve "C") Pinehurst of Atascocita, Section 1 - Phase 2	\$106,944 \$1,002,580	\$33,000 \$301,000	\$139,944 \$1,303,580	Approximately 14,493 LF	200	210		\$148,341	\$1,420,902						
Golf Villas of Atascocita (Pinehurst Section 3, Reserve "A")	\$312,708	\$94,000	\$406,708	Approximately 2,200 LF	210	210			\$443,312						
Pinehurst of Atascocita, Section 4	\$799,957	\$240,000	\$1,039,957	Approximately 8,200 LF						\$1,164,752					
Kings River Drive	\$272,824	\$82,000	\$354,824	Approximately 1,738 LF	100	120				\$397,403					
Atascocita Shores, Section 4 Atascocita Shores, Section 6	\$840,904 \$505,050	\$253,000	\$1,093,904 \$657,050	Approximately 8,026 LF Approximately 3,971 LF	150	180					\$1,257,990 \$755,608				
Pinehurst of Atascocita, Section 7	\$1,115,491	\$152,000 \$335,000	\$1,450,491	**	130	180			1		\$755,008	\$1,711,579			
Atascocita Shores, Section 5	\$302,765	\$91,000		Approximately 11,341 LF Approximately 1,600 LF	1				+			\$464,643			
Pinehurst of Atascocita, Section 11	\$444,594	\$134,000	\$578,594	Approximately 3,180 LF	200	210						\$682,741			
Atascocita Town Center, Section 1	\$587,689	\$177,000	\$764,689	Approximately 6,230 LF									\$925,274		
This come form control of the contro				Approximately 6,260 LF	150	180							\$1,351,179		
7 Atascocita Town Center, Section 2	\$858,677	\$258,000	\$1,116,677											\$632,732	
		\$118,000	\$1,116,677 \$510,268	Approximately 515 LF										3032,732	1
Atascocita Town Center, Section 2 Pinehurst of Atascocita, Sec. 3 Reserve "C" (Club Point) Near PHA sec 2 Island Greens	\$858,677 \$392,268 \$270,418	\$118,000 \$82,000	\$510,268 \$352,418	Approximately 515 LF Approximately 1,330 LF										\$436,998	
Atascocita Town Center, Section 2 Pinehurst of Atascocita, Sec. 3 Reserve "C" (Club Point) Near PHA sec 2 Island Greens Water Plant No. 2 (12" Water Line to West Lake Houston Parkway)	\$858,677 \$392,268 \$270,418 \$181,586	\$118,000 \$82,000 \$55,000	\$510,268 \$352,418 \$236,586	Approximately 515 LF	90	150								\$436,998 \$293,367	
Atascocita Town Center, Section 2 Pinehurst of Atascocita, Sec. 3 Reserve "C" (Club Point) Near PHA sec 2 Island Greens Water Plant No. 2 (12" Water Line to West Lake Houston Parkway)	\$858,677 \$392,268 \$270,418 \$181,586 \$13,249,738	\$118,000 \$82,000 \$55,000 \$3,984,000	\$510,268 \$352,418	Approximately 515 LF Approximately 1,330 LF		150	\$3,262,466	\$1,960,427	\$1,864,213	\$1,562,155	\$2,013,597	\$2,858,963	\$2,276,453	\$436,998	\$0
Atascocita Town Center, Section 2 Pinehurst of Atascocita, Sec. 3 Reserve "C" (Club Point) Near PHA sec 2 Island Greens Water Plant No. 2 (12" Water Line to West Lake Houston Parkway) Abtotal Iff Station No. 1 (8411 FM 1960 East; HCMUD 132 = 55.18%, HCMUD 151 = 10.18	\$858,677 \$392,268 \$270,418 \$181,586 \$13,249,738 %, HCMUD 153 =	\$118,000 \$82,000 \$55,000 \$3,984,000 = 34.64%)	\$510,268 \$352,418 \$236,586 \$17,233,738	Approximately 515 LF Approximately 1,330 LF Approximately 550 LF	90		\$3,262,466	\$1,960,427	\$1,864,213	\$1,562,155	, , , , , , , ,	\$2,858,963	\$2,276,453	\$436,998 \$293,367	\$0
Atascocita Town Center, Section 2 Pinehurst of Atascocita, Sec. 3 Reserve "C" (Club Point) Near PHA sec 2 Island Greens Water Plant No. 2 (12" Water Line to West Lake Houston Parkway) Abotal Iff Station No. 1 (8411 FM 1960 East; HCMUD 132 = 55.18%, HCMUD 151 = 10.18 Recoat wet well, piping and valve vault	\$858,677 \$392,268 \$270,418 \$181,586 \$13,249,738 %, HCMUD 153 = \$82,770	\$118,000 \$82,000 \$55,000 \$3,984,000 = 34.64%) \$25,000	\$510,268 \$352,418 \$236,586 \$17,233,738	Approximately 515 LF Approximately 1,330 LF		60					\$123,936			\$436,998 \$293,367 \$1,363,097	
Atascocita Town Center, Section 2 Pinchurst of Atascocita, Sec. 3 Reserve "C" (Club Point) Near PHA sec 2 Bland Greens Water Plant No. 2 (12" Water Line to West Lake Houston Parkway) abtotal fit Station No. 1 (8411 FM 1960 East; HCMUD 132 = 55.18%, HCMUD 151 = 10.18 Recoat wet well, piping and valve vault	\$858,677 \$392,268 \$270,418 \$181,586 \$13,249,738 %, HCMUD 153 =	\$118,000 \$82,000 \$55,000 \$3,984,000 = 34.64%)	\$510,268 \$352,418 \$236,586 \$17,233,738	Approximately 515 LF Approximately 1,330 LF Approximately 550 LF	90		\$3,262,466	\$1,960,427	\$1,864,213	\$1,562,155	, , , , , , , ,	\$2,858,963	\$2,276,453	\$436,998 \$293,367	\$0 \$0
Atascocita Town Center, Section 2 Pinehurst of Atascocita, Sec. 3 Reserve "C" (Club Point) Near PHA sec 2 Island Greens Water Plant No. 2 (12" Water Line to West Lake Houston Parkway) Abotal Iff Station No. 1 (8411 FM 1960 East; HCMUD 132 = 55.18%, HCMUD 151 = 10.18 Recoat wet well, piping and valve vault	\$858,677 \$392,268 \$270,418 \$181,586 \$13,249,738 %, HCMUD 153 = \$82,770	\$118,000 \$82,000 \$55,000 \$3,984,000 = 34.64%) \$25,000	\$510,268 \$352,418 \$236,586 \$17,233,738	Approximately 515 LF Approximately 1,330 LF Approximately 550 LF	90	60					\$123,936			\$436,998 \$293,367 \$1,363,097	
Atascocita Town Center, Section 2 Pinehurst of Atascocita, Sec. 3 Reserve "C" (Club Point) Near PHA sec 2 Island Greens Water Plant No. 2 (12" Water Line to West Lake Houston Parkway) Ibitotal Iff Station No. 1 (8411 FM 1960 East; HCMUD 132 = 55.18%, HCMUD 151 = 10.18 Recoat wet well, piping and valve vault Ibitotal Iff Station No. 2 (7603 Kings River Drive) Recoat wet well, piping and valve vault Ibitotal	\$858,677 \$392,268 \$270,418 \$181,586 \$13,249,738 %, HCMUD 153 - \$82,770 \$82,770	\$118,000 \$82,000 \$55,000 \$3,984,000 = 34.64%) \$25,000	\$510,268 \$352,418 \$236,586 \$17,233,738 \$107,770 \$107,770	Approximately 515 LF Approximately 1,330 LF Approximately 550 LF 2018: LS in good overall condition(2015). 20' x31'	90	60 Sani	\$0				\$123,936			\$436,998 \$293,367 \$1,363,097	
Atascocita Town Center, Section 2 Pinehurst of Atascocita, Sec. 3 Reserve "C" (Club Point) Near PHA sec 2 Island Greens Water Plant No. 2 (12" Water Line to West Lake Houston Parkway) bitotal iff Station No. 1 (8411 FM 1960 East; HCMUD 132 = 55.18%, HCMUD 151 = 10.18 Recoat wet well, piping and valve vault bitotal iff Station No. 2 (7603 Kings River Drive) Recoat wet well, piping and valve vault bitotal iff Station No. 3 (21305 Atascocita Point Drive)	\$858,677 \$392,268 \$270,418 \$181,586 \$13,249,738 %, HCMUD 153 = \$82,770 \$82,770 \$175,750	\$118,000 \$82,000 \$55,000 \$3,984,000 = 34.64%) \$25,000 \$25,000 \$53,000	\$510,268 \$352,418 \$236,586 \$17,233,738 \$107,770 \$107,770 \$228,750 \$228,750	Approximately 515 LF Approximately 1,330 LF Approximately 550 LF 2018: LS in good overall condition(2015). 20' x31' 12' Ø x 22', 6" Interior Piping	90	60 Sani 60	\$0 \$235,613 \$235,613	\$0	\$0	\$0	\$123,936 \$123,936	\$0	\$0	\$436,998 \$293,367 \$1,363,097	\$0
Atascocita Town Center, Section 2 Pinehurst of Atascocita, Sec. 3 Reserve "C" (Club Point) Near PHA sec 2 Island Greens Water Plant No. 2 (12" Water Line to West Lake Houston Parkway) bitotal iff Station No. 1 (8411 FM 1960 East; HCMUD 132 = 55.18%, HCMUD 151 = 10.18 Recoat wet well, piping and valve vault bitotal iff Station No. 2 (7603 Kings River Drive) Recoat wet well, piping and valve vault bitotal iff Station No. 3 (21305 Atascocita Point Drive) Recoat wet well, piping and valve vault	\$858,677 \$392,268 \$270,418 \$181,586 \$13,249,738 \$4, HCMUD 153 = \$82,770 \$175,750 \$175,750 \$87,090	\$118,000 \$82,000 \$55,000 \$3,984,000 = 34.64%) \$25,000 \$33,000 \$53,000 \$27,000	\$510,268 \$352,418 \$236,586 \$17,233,738 \$107,770 \$107,770 \$228,750	Approximately 515 LF Approximately 1,330 LF Approximately 550 LF 2018: LS in good overall condition(2015). 20' x31'	90	60 Sani	\$0 \$235,613 \$235,613 \$117,513	\$0	\$0	\$0	\$123,936 \$123,936	\$0	\$0	\$436,998 \$293,367 \$1,363,097	\$0
Atascocita Town Center, Section 2 Pinehurst of Atascocita, Sec. 3 Reserve "C" (Club Point) Near PHA sec 2 Island Greens Water Plant No. 2 (12" Water Line to West Lake Houston Parkway) bitotal iff Station No. 1 (8411 FM 1960 East; HCMUD 132 = 55.18%, HCMUD 151 = 10.18 Recoat wet well, piping and valve vault bitotal iff Station No. 2 (7603 Kings River Drive) Recoat wet well, piping and valve vault bitotal iff Station No. 3 (21305 Atascocita Point Drive)	\$858,677 \$392,268 \$270,418 \$181,586 \$13,249,738 %, HCMUD 153 = \$82,770 \$82,770 \$175,750	\$118,000 \$82,000 \$55,000 \$3,984,000 = 34.64%) \$25,000 \$25,000 \$53,000	\$510,268 \$352,418 \$236,586 \$17,233,738 \$107,770 \$107,770 \$228,750 \$228,750	Approximately 515 LF Approximately 1,330 LF Approximately 550 LF 2018: LS in good overall condition(2015). 20' x31' 12' Ø x 22', 6" Interior Piping	90	60 Sani 60	\$0 \$235,613 \$235,613	\$0	\$0	\$0	\$123,936 \$123,936	\$0	\$0	\$436,998 \$293,367 \$1,363,097	\$0

Harris County Municipal Utility District No. 132 Capital Improvement Projects June 25, 2020

				June 25, 2020											
	2020 Estimated					Estimated									4
77 MV 78 4 4	Construction	Engineering and	Total District		Estimated Design	Construction	EVE 2021	EVE 2022	EVE 2022	EVE 2024	EVE 2025	EVE 2026	EVE 2025	EVE 2020	EVE 2020
Facility Projects	Costs	15% Contingency	Cost	Notes	Duration	Duration	FYE 2021	FYE 2022	FYE 2023	FYE 2024	FYE 2025	FYE 2026	FYE 2027	FYE 2028	FYE 2029
nitary Sewer Collection System				M 1 1 ' 200/ Cd 704 MT 412 C C1 d 45000 MT C 1 1' 1 'd			ı	ı	ı	ı				I	1
M 1 1 G ID 1 175 d	0.42.000	6102.000	0025000	Manhole coating assumes 30% of the 784 MHs at 12 ft of depth at \$200/VF. Can be combined with		120-150			01/717/	01/515/	01/515/	01/515/	01/717/	***	002.07/
Manhole Survey and Rehabilitation	\$642,880	\$193,000	\$835,880	collection system rehab based on TV inspection. MH inspection at \$100/MH					\$167,176	\$167,176	\$167,176	\$167,176	\$167,176	\$92,876	\$92,876
Cleaning and TV Inspection of Collection System	\$386,400	\$58,000		Approx 138,000 LF of Sanitary Sewer TV approx 15,000/yr	0	30			\$49,377.78	\$49,378	\$49,378	\$49,378	\$49,378	\$49,378	\$49,378
llection System Rehabilitation				airs/7000 ft. and 10ff of CIPP/ 7,000 LF point repairs @ \$500/ea and CIPP @ 40/LF.											
Atascocita Shores Sections, 1, 2, and 3	\$25,265	\$8,000	\$33,265	17,005 LF	120	150			\$36,258						
Atascocita Shores Sections, 4, 5, and 6	\$21,365	\$7,000	\$28,365	14,380 LF	120	120				\$31,768	*****				
Pines of Atascocita Sections 1 and 2	\$23,437	\$8,000	\$31,437	15,775 LF 7.933 LF	120	150					\$36,153	610.620			
Atascocita Town Center Section 1 and 2 Parkside at Kingwood Glen	\$11,786 \$2,373	\$4,000	\$15,786	1,597 LF	4							\$18,628 \$3,980			
Golf Villas of Atascocita (Pinehurst Section 3. Reserve "A")	\$2,373 \$2,928	\$1,000	\$3,373	1,971 LF	4							\$3,980 \$4.635			
West Lake Houston Parkway	\$2,926	\$1,000 \$1,000	\$3,928 \$3,344	1,578 LF	120	120						\$3,946			
Pinehurst of Atascocita Section 1	\$32,637	\$1,000	\$42,637	21.967 LF	120	180						\$3,540	\$51,590		
Pinehurst of Atascocita Section 2	\$17,956	\$6,000	\$23,956	12,086 LF	120	100							\$51,570	\$29,706	
Atascocita Villas Section 1/Pinehurst of Atascocita Section 3	\$2,147	\$1,000	\$3,147	11.445 LF	+									\$3,902	
Island Greens	\$1,755	\$1,000	\$2,755	1,181 LF	120	150								\$3,416	
Kings River Estates	\$22.217	\$7,000	\$29,217	14,954 LF	120	150								Ψυ,	\$37,106
Pinehurst of Atascocita Section 4	\$8,448	\$3,000	\$11,448	5,686 LF											12.,.00
Pinehurst of Atascocita, Section 7	\$15,177	\$5,000	\$20,177	10,215 LF											
Pinehurst of Atascocita, Section 11	\$6,776	\$3,000	\$9,776	4,561 LF											
Trunkmains for PHS and AS North of 1960	\$3,612	\$2,000	\$5,612	2,431 LF											
12" Trunkmain for PHS and AS on 1960 and Ata. Shores	\$2,287	\$1,000	\$3,287	1,539 LF											
btotal	\$1,029,280	\$251,000	\$1,280,280				\$0	\$0	\$252,812	\$248,322	\$252,706	\$247,743	\$268,144	\$179,277	\$179,359
ascocita Regional Wastewater Treatment Plant (17.11% Share)															
Site Rehabilitation Including Access Bridges, New Light Fixtures, Recoat Piping and Buildings	\$40,140	\$13,000	\$53,140		60	90	\$54,734								
Digester Improvement Including Knife Gates and Diffusers	\$20,224	\$7,000	\$27,224		60	120	\$28,041								
Thickener Sludge Pump Addition	\$4,517	\$2,000	\$6,517		60	90	\$6,713								
Aeration Basin Improvments Including Gate Lifts	\$4,209	\$2,000	\$6,209		60	30	\$6,395								
	\$97,527	\$30,000	\$127,527				\$0,393	0125 150							
Replacement of Small Belt Press with Larger Belt Press		********			60	60		\$135,179							
Chlorine Contact Basin Wall Addition	\$58,516	\$18,000	\$76,516		60	60			\$83,403						
Addition of VFD to Blower No. 1 and 4	\$49,174	\$15,000	\$64,174		60	60				\$71,875	\$73,800				
Headworks Improvement and Fine Screens Addition	\$170,621	\$52,000	\$222,621		60	60				\$249,335	\$256,014				
SCADA Installation	\$139,720	\$42,000	\$181,720		60	60				4217,000	0=0,011	\$214,430			
	\$584.649	\$181,000	\$765,649		- 00	00	\$95.883	0125 150	002 102	6221.210	0220 014		\$0	\$0	.\$0
btotal Grand	\$384,049	\$181,000	\$/65,649				\$95,883	\$135,179	\$83,403	\$321,210	\$329,814	\$214,430	\$0	30	30
CMUD 151 Shared 15" Sanitary Sewers (HCMUD 132 share varies)	mpp	TDD	mp.p	A CY 2000 1175 1 1 1 1 1 1 1 1 1 1 1 1 1 1 1 1 1				ı	1	ı					
Line A Rehabilitation (Kings Park Way; HCMUD 132 = 79.8%)	TBD	TBD	TBD	As of June 2020, no rehabilitation project currently planned per HCMUD 151 engineer.											
Line B Rehabilitation (Kings Park Way; HCMUD 132 = 74.6%)	TBD	TBD	TBD	As of June 2020, no rehabilitation project currently planned per HCMUD 151 engineer.											
Line C Rehabilitation (Kings Park Way; HCMUD 132 = 71.6%))	TBD	TBD	TBD	As of June 2020, no rehabilitation project currently planned per HCMUD 151 engineer.											
Line E Rehabilitation (Texas Laurel Trail; HCMUD 132 = 87.6%)	TBD	TBD	TBD	As of June 2020, no rehabilitation project currently planned per HCMUD 151 engineer.											
btotal	\$0	\$0	\$0												
CMUD 151 Shared 30" Sanitary Sewer on West Lake Houston Parkway (HCMUD 1	32 = 39.3%)														
Sanitary Sewer Rehabilitation	TBD	TBD	TBD	As of June 2020, no rehabilitation project currently planned per HCMUD 151 engineer.											
btotal	\$0	\$0	\$0												
CMUD 151 Lift Station No. 3 (Kings River Village; HCMUD 132 = 71.6%)															•
Lift Station Improvements and Rehabilitation	TBD	TBD	TBD	As of June 2020, no rehabilitation project currently planned per HCMUD 151 engineer.											
Force Main Rehabilitation (Line D)	TBD	TBD	TBD	As of June 2020, no rehabilitation project currently planned per HCMUD 151 engineer.											
btotal	\$0	\$0	\$0												
CMUD 151 Lift Station No. 4 (Parkside at Kingwood Glen; HMCUD 132 = 75.58%)															
Lift Station Improvements and Rehabilitation	TBD	TBD	TBD	As of June 2020, no rehabilitation project currently planned per HCMUD 151 engineer.											
btotal	\$0	\$0	\$0												
CMUD 132 Storm Sewer Rehab & Maintenance															
No projects currently identified	TBD	TBD	TBD												
btotal	\$0	\$0	\$0												

Page 2 of 2

Interconnects Established with MUD 151 on Kings River Drive and Pinehurst Shadows Drive.

MUD 132 recently extended the main water service lines on Atascocita Shores/Kings River Drive and Pinehurst Shadows Drive to connect with water service in the neighboring MUD 151 to provide an alternate loop water source in the event of an outage in the service lines on Atascocita Shores Drive. The need for this enhancement to our system was identified in July 2018 when the City of Houston interrupted water supply to the northern section of MUD 132 while replacing a drainage culvert under Atascocita Shores Drive. Water service was out longer than planned due to failures by the contractor employed by the City of Houston.

Water service throughout the District is configured on a grid. A failure or interruption at one area can be serviced by water coming from the other direction. The geography and growth timing at the northern end of Atascocita Shores Drive resulted in dead end lines and no grid pattern. The optimum solution is the two interconnects with the adjoining district. We have interconnects in other areas primarily for back up to water plant outages.

The interconnect grid is not automatic like the grid throughout the greater community. Inframark will open the interconnect valves when needed and calculate the water taken to permit the district to repay MUD 151.

July 15, 2020

WATER LINE REPLACEMENT UPDATE - PHASE 2

Harris County Municipal Utility District No. 132 ("the District") began a fifteen-year program to replace existing water lines and related appurtenances throughout the District. Phase 1 in Pines of Atascocita Section 1, Pines of Atascocita Section 2 and Atascocita Shores Section 1 is wrapping up. All homes have been converted to the new system. Lawn repairs and site cleanup should be completed by the end of July.

Phase II has been defined to include replacing water lines and related appurtenances in Pinehurst of Atascocita Section 2, Atascocita Villas Section 1, Club Point at Pinehurst of Atascocita Section 3, and Atascocita Shores Section 2. Field survey work is completed and preliminary design engineering is being finalized. After required agency review of plans, bids are scheduled for the third quarter of 2020 with construction to begin in January 2021.

Like Phase 1, Phase 2 will involve replacement of existing water lines with new PVC (polyvinyl chloride) pipe, replacement of existing fire hydrants and the installation of new service leads from the new water mains to the individual water meters for each home or business.

The majority of the construction will be performed by trenchless methods in order to limit disturbances to above-ground improvements such as driveways, landscaping and trees. All work will be performed within the road right-of-way or within existing easements. The existing water lines will be cut, plugged and abandoned in place upon conversion to the new lines.

Construction costs are being funded from sales tax revenue generated by the Strategic Partnership Agreement with the City of Houston signed in 2005 to prevent annexation. There should be no increase in the District's ad valorem property tax rate to fund the water line replacement projects.

July 15, 2020